BB Breaux-Smith Road Doloroso

Wilkinson County, Mississippi, 365.68 AC +/-

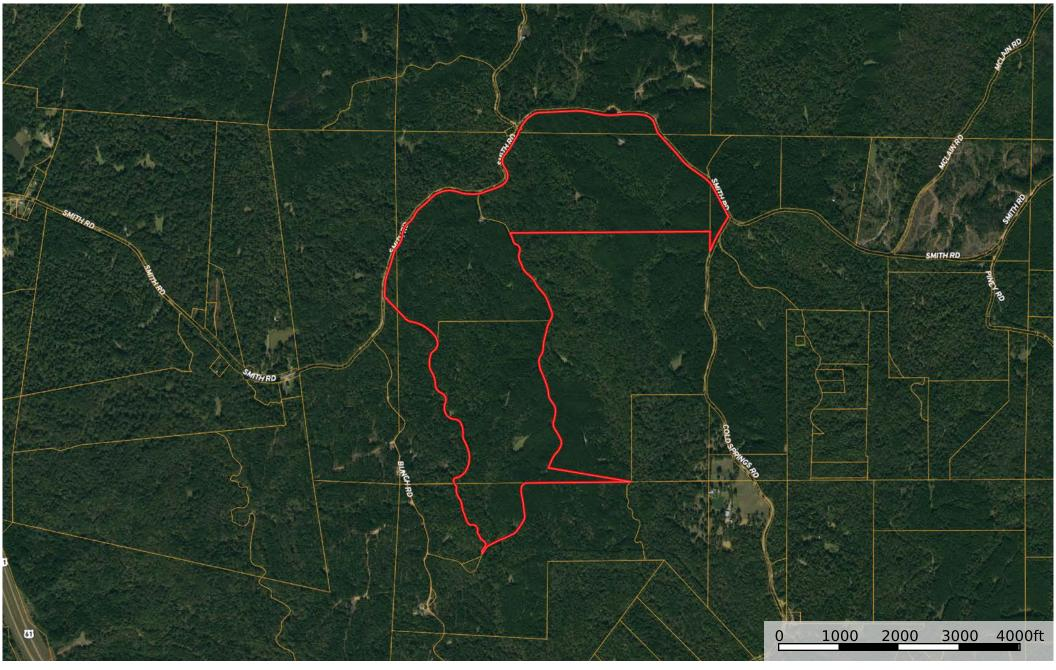








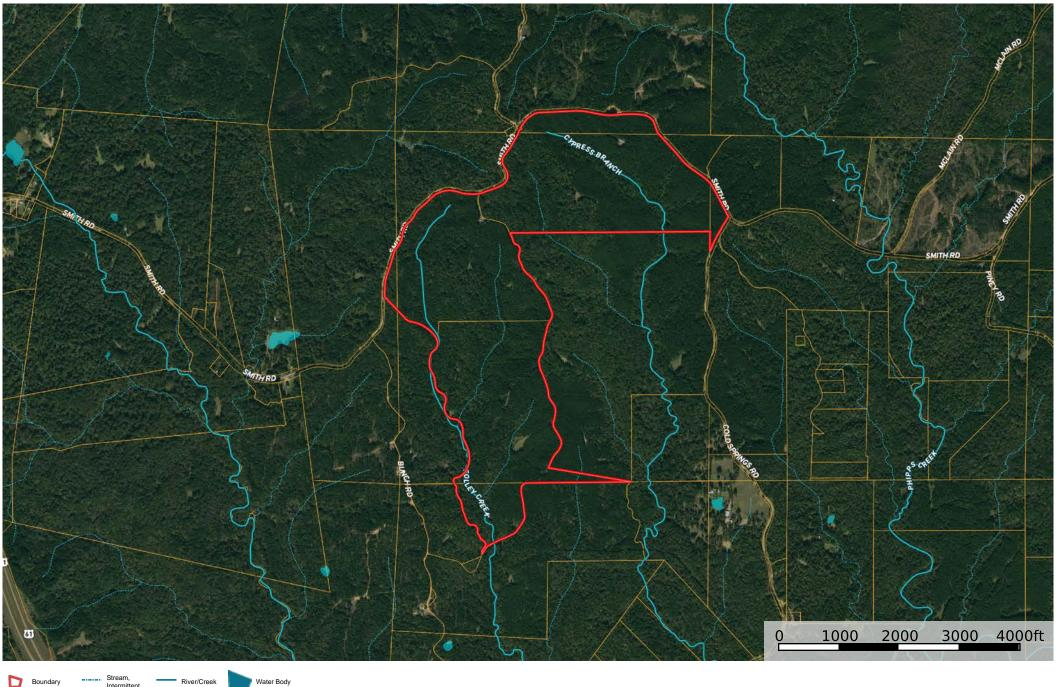








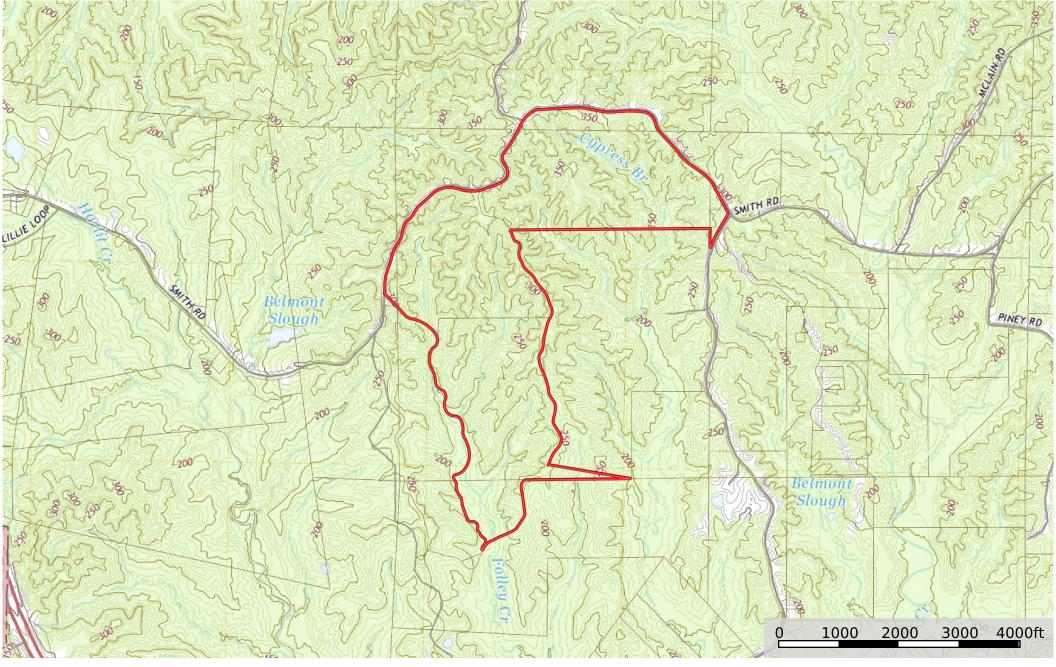




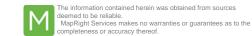
BB Breaux-Smith Road Doloroso

Wilkinson County, Mississippi, 365.68 AC +/-

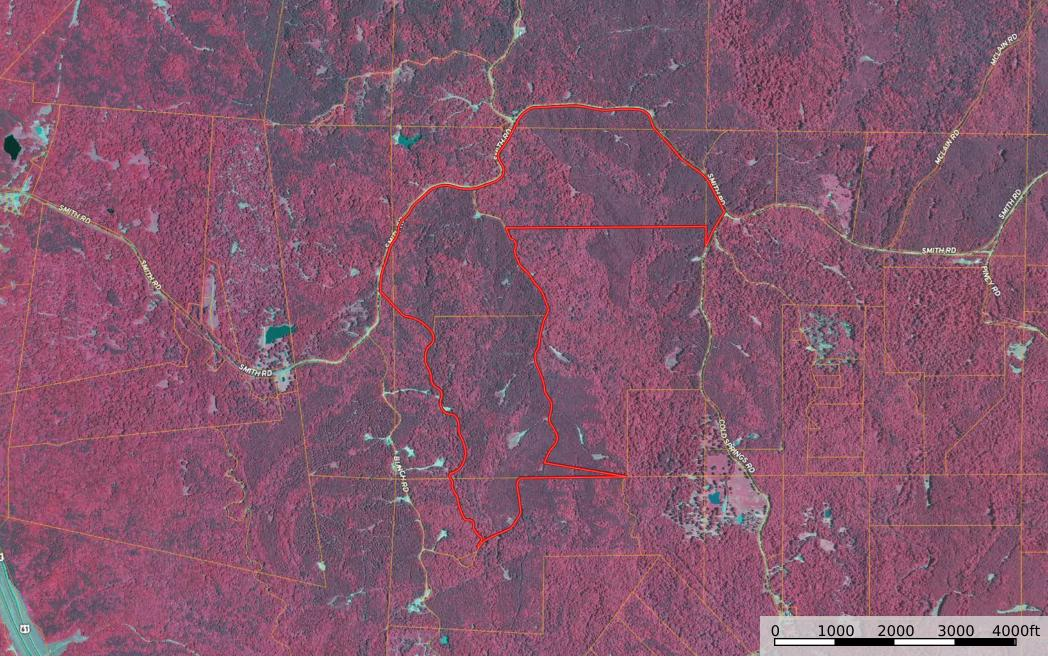








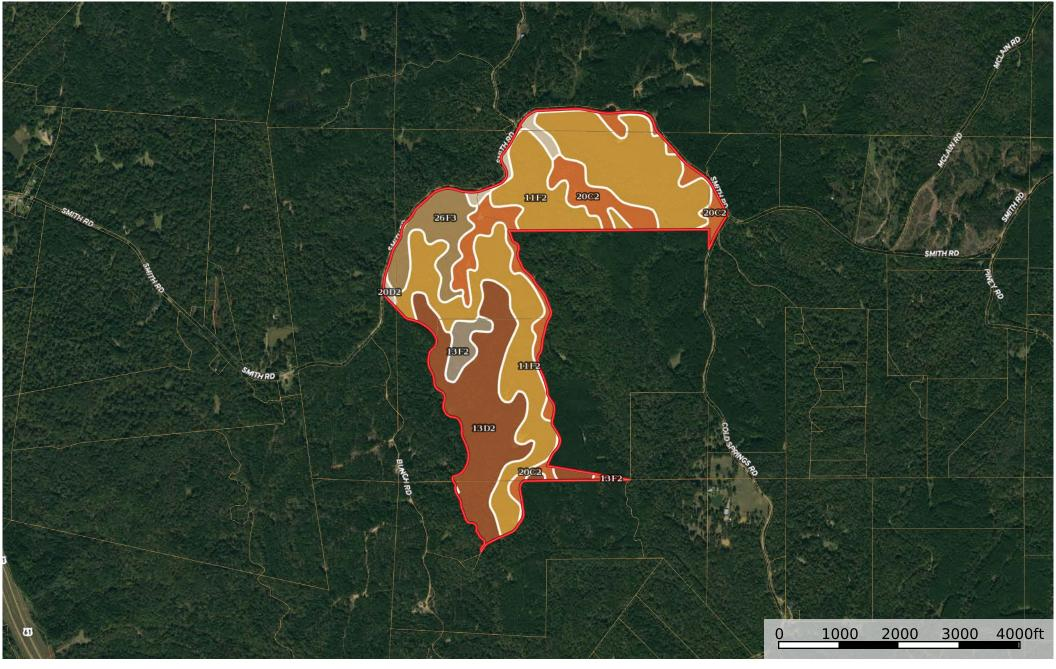
















| **Boundary** 366.98 ac

SOIL CODE	SOIL DESCRIPTION	ACRES	%	СРІ	NCCPI	CAP
11F2	Lexington-Smithdale complex, 5 to 40 percent slopes, eroded	179.3 6	48.88	0	49	6e
13D2	Lorman silt loam, 8 to 15 percent slopes, eroded	82.42	22.46	0	49	6e
20C2	Providence silt loam, 5 to 8 percent slopes, eroded	58.77	16.02	0	28	3e
26F3	Saffell gravelly sandy loam, 15 to 40 percent slopes, severely eroded	28.67	7.81	0	8	7e
13F2	Lorman silt loam, 15 to 45 percent slopes, eroded	9.41	2.56	0	12	7e
20D2	Providence silt loam, 8 to 12 percent slopes, eroded	8.35	2.28	0	32	4e
TOTALS		366.9 6(*)	100%	1	41.1	5.58

^(*) Total acres may differ in the second decimal compared to the sum of each acreage soil. This is due to a round error because we only show the acres of each soil with two decimal.



Grazing Cultivation

- (c) climatic limitations (e) susceptibility to erosion
- (s) soil limitations within the rooting zone (w) excess of water