Bergevin South New Freeway

Irrigated Farm/Homesites

1 Mile West Wine Valley Golf Course

Asking Price: \$1,750,000

Total Assessor Acres: 107.3 acres

Irrigated Acres: 102.3 acres +-

Water Rights: See attached Water Right Summary.

Current Farm Lease: Year to Year lease. 20% net crop share to landowner.

Property Taxes: \$540.90 +- (2021)

Soil Information: See attached Soils map.

Improvements: 46x40 Shop, several misc outbuildings, buried mainline and pumping

stations. Domestic well. Needs new pump. PP&L electricity.

Access: From existing Highway 12.

Zoning: 10 acres Minimum.

To the West of this property is Parcel #340727110003 with 12.29 acres. This parcel is landlocked and may require an easement at later date along the West property boundary of the subject.

Seller owns approx. 100 acres to the South and would consider moving homesites to this property. Price to be negotiated between seller and buyer.

If the adjacent 170.3 acres sells to a different buyer there will need to be joint use and maintenance agreements and easements for the pumps, mainline and access prepared by seller's attorney.



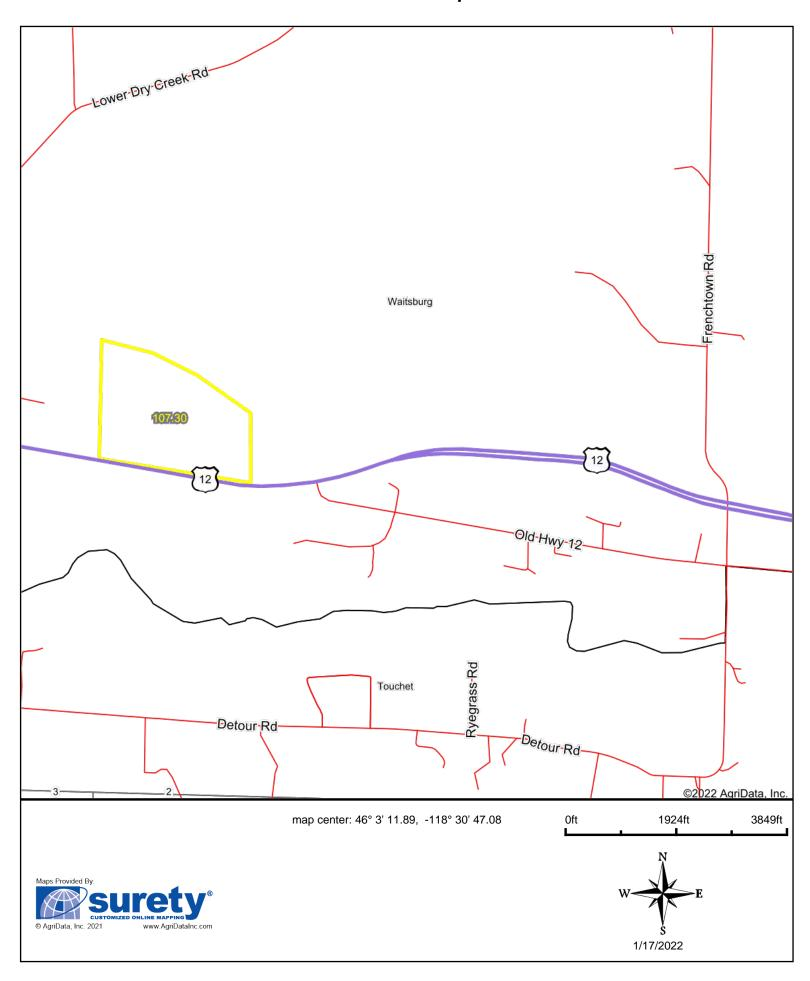
320 N. Colville Street-Walla Walla, WA 99362 Office: 509-524-9055

Mark Grant, Accredited Land Consultant-Broker/Owner mark.grant@heritagelandgroup.com
Cell: 509-520-1906

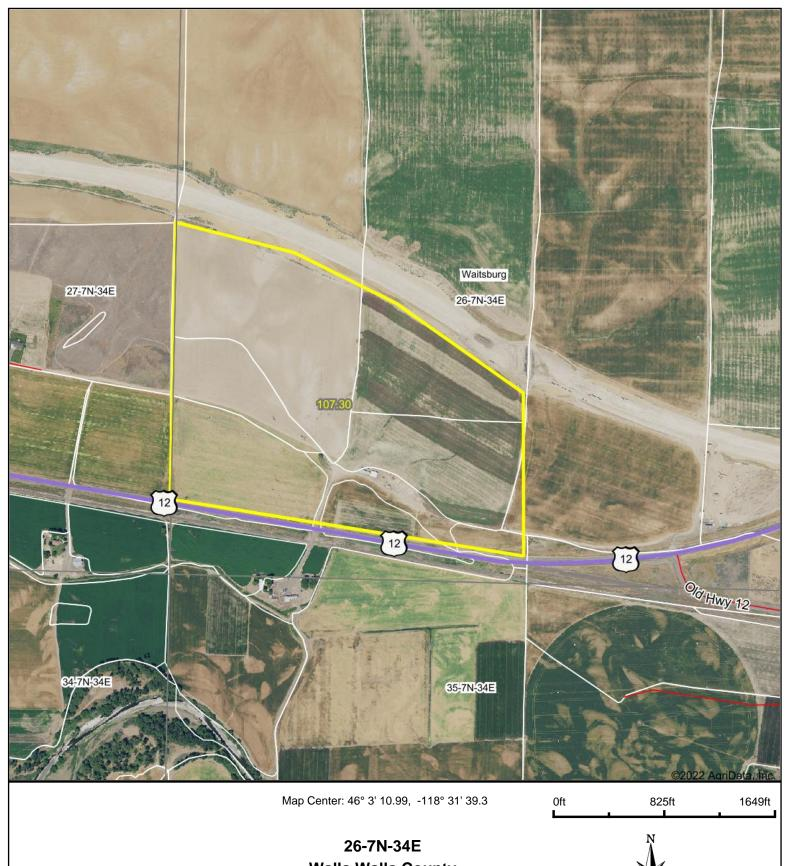
Michael Grant-Broker michael@heritagelandgroup.com Cell: 509-520-0895

This information is deemed reliable, but not guaranteed. Under no circumstances should the information contained herein be relied upon by any person in making a decision to purchase any of the described properties. Be advised prospective purchasers to verify all information in regard to the property by their own independent investigation and, in particular, to verify, if important to them, room sizes, the square footage, lot size, property boundaries, age of structures, school, district, flood insurance, zoning, restrictions and easements, fixtures or personal property excluded, and availability of water and sewer prior to submitting an offer to purchase the property.

Overview Map



Aerial Map



SUPETY

© AgriData, Inc. 2021

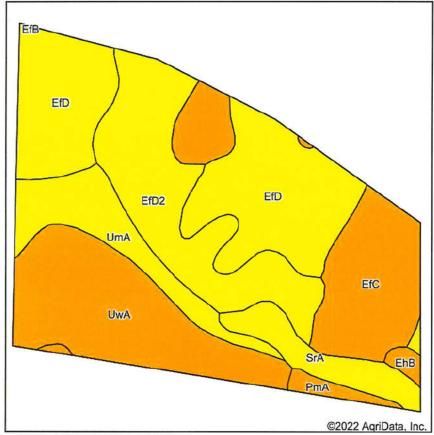
Superior on Line Mapping


www.AgriDataInc.com

Walla Walla County
Washington



Soils Map





State: Washington
County: Walla Walla
Location: 26-7N-34E
Township: Waitsburg
Acres: 107.3
Date: 1/17/2022





Soils data provided by USDA and NRCS.

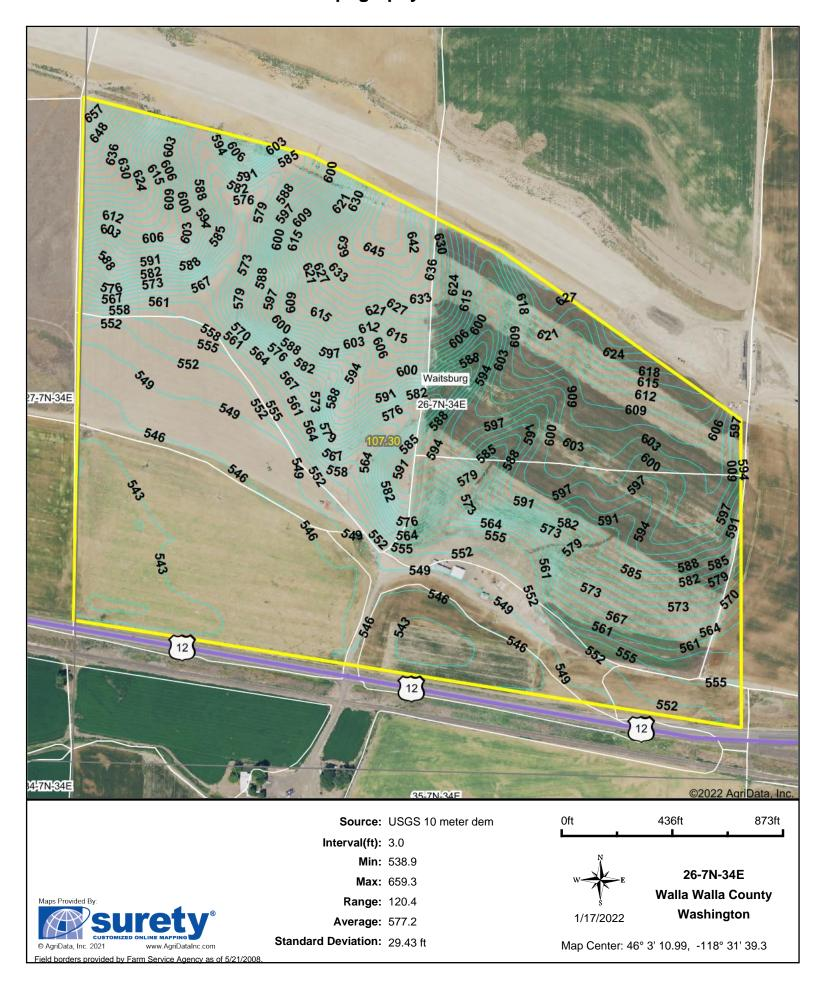
Area	Symbol: WA67	1, Soil	Area Vers	ion: 6		
Code	Soil Description	Acres	Percent of field	Non-Irr Class Legend	Non- Irr Class *c	Irr Class *c
EfD	Ellisforde silt loam, 15 to 30 percent slopes	29.57	27.6%		IVe	Vle
UwA	Umapine very fine sandy loam, leached surface, 0 to 3 percent slopes	21.15	19.7%		IIIs	Ills
EfD2	Ellisforde silt loam, 15 to 30 percent slopes, eroded	21.00	19.6%		IVe	Vle
EfC	Ellisforde silt loam, 8 to 15 percent slopes	17.23	16.1%		llle	IVe
UmA	Umapine silt loam, 0 to 3 percent slopes	9.69	9.0%		IVs	lle
SrA	Stanfield silt loam, 0 to 3 percent slopes	6.12	5.7%		IVs	IVs
PmA	Pedigo silt loam, 0 to 3 percent slopes	1.65	1.5%		lllw	llw



EhB	Ellisforde silt loam, hardpan variant, 3 to 8 percent slopes	0.83	0.8%	IIIe	IIIe
EfB	Ellisforde silt loam, 3 to 8 percent slopes	0,06	0.1%	IIIe	IIIe
Weighted Average					4.53

^{*}c: Using Capabilities Class Dominant Condition Aggregation Method Soils data provided by USDA and NRCS.

Topography Contours



Topography Hillshade

