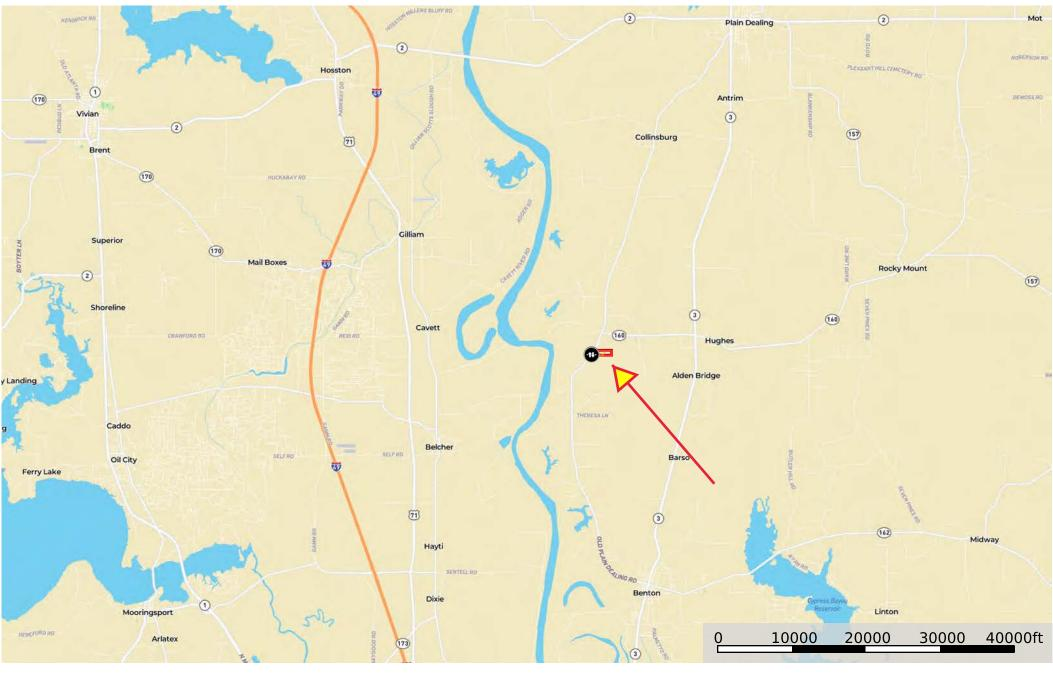
## **Grammer 40**

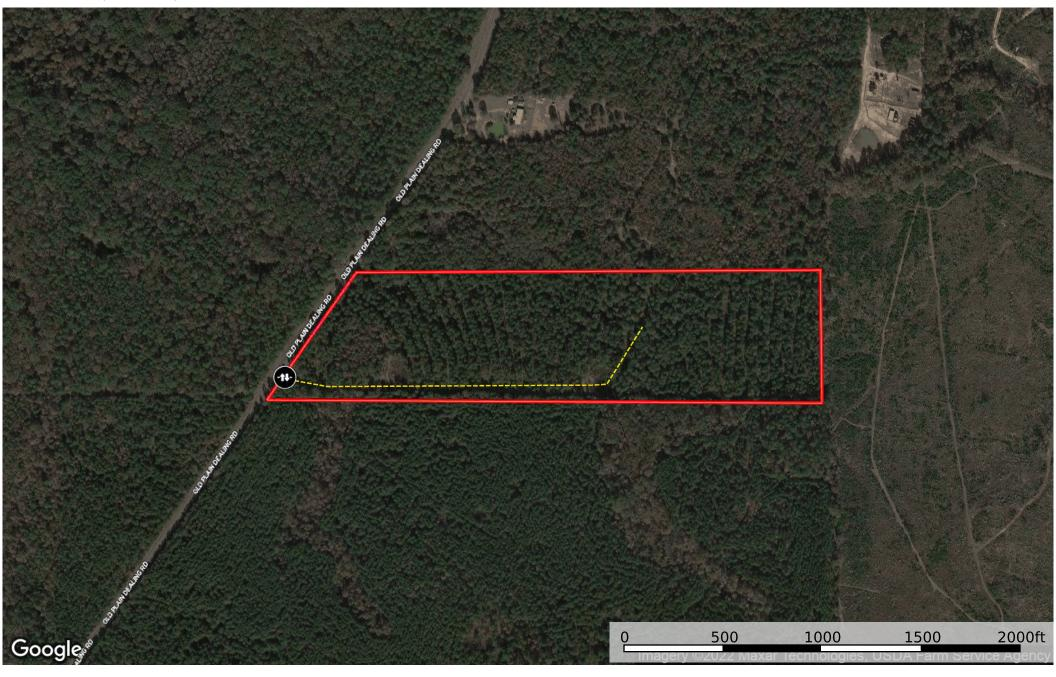
Bossier Parish, Louisiana, 40 AC +/-





Road / Trail

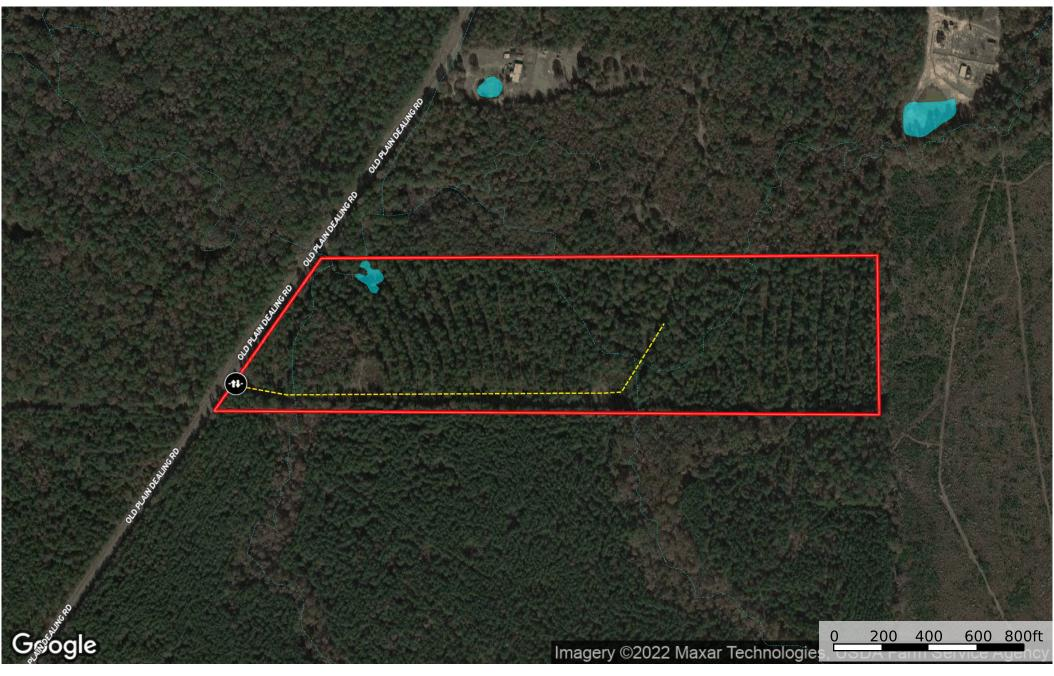
Boundary

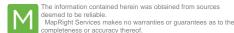




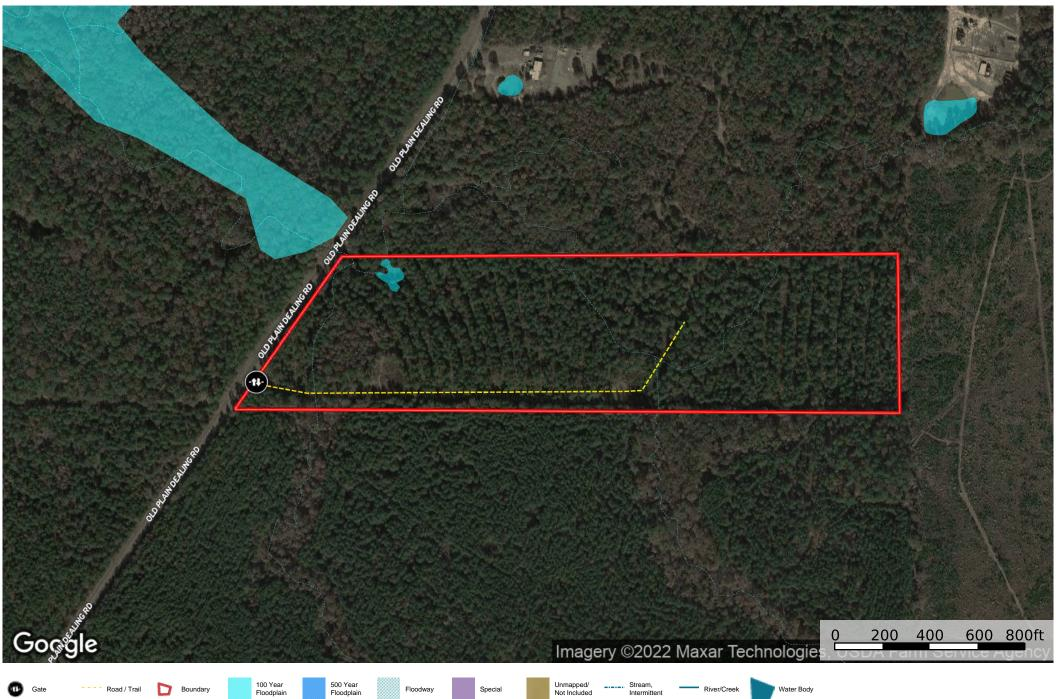
Road / Trail

Boundary





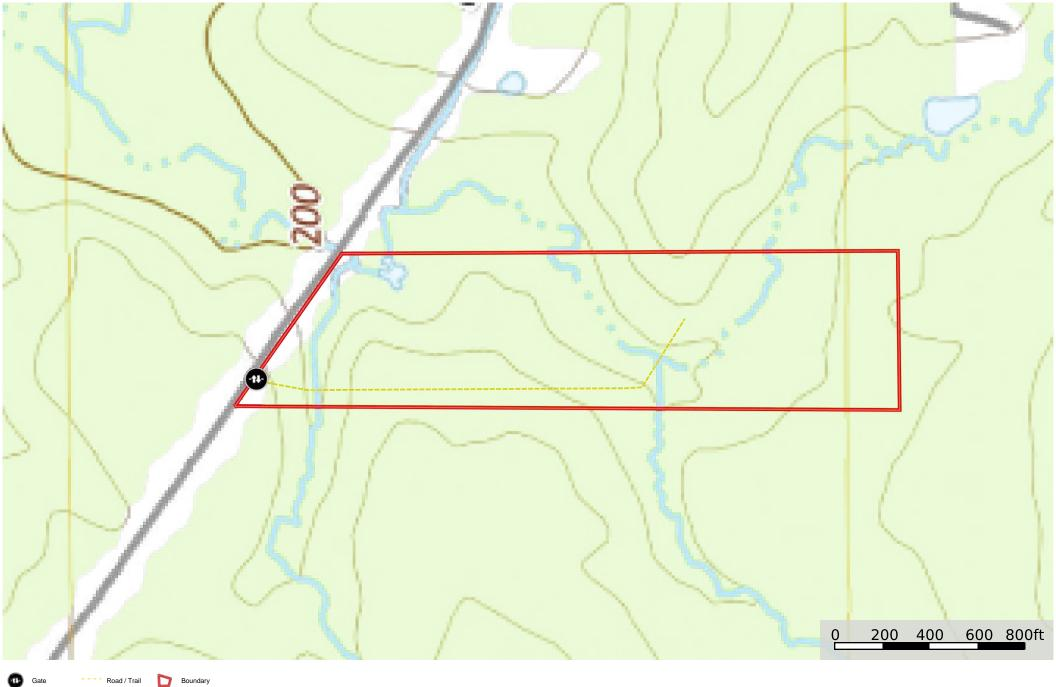
Road / Trail



## **Grammer 40**

Bossier Parish, Louisiana, 40 AC +/-







Road / Trail

Southern States Realty















## Boundary 38.64 ac

SOIL CODE	SOIL DESCRIPTION	ACRES	%	СРІ	NCCPI	CAP
SaF	Sacul fine sandy loam, 5 to 15 percent slopes	16.89	43.71	0	74	6e
GYA	Guyton-Ouachita silt loams, 0 to 1 percent slopes, frequently flooded	14.53	37.6	0	50	5w
WrA	Wrightsville silt loam, 0 to 1 percent slopes	6.66	17.24	0	58	3w
MeB	Metcalf silt loam, 0 to 2 percent slopes	0.38	0.98	0	74	2w
SaC	Sacul fine sandy loam, 1 to 5 percent slopes, moist	0.18	0.47	0	81	4e
TOTALS		38.64( *)	100%	1	62.25	5.06

<sup>(\*)</sup> Total acres may differ in the second decimal compared to the sum of each acreage soil. This is due to a round error because we only show the acres of each soil with two decimal.



- (c) climatic limitations (e) susceptibility to erosion
- (s) soil limitations within the rooting zone (w) excess of water