134+/- WREP Acres Sunflower County, MS



Take a look at these three land tracts, totaling 134+/- acres of WREP in Sunflower County, South of Ruleville, MS. This property has five duck holes and several deer flood plots covered with deer and rabbit tracks. The Sunflower River is wrapped around this gorgeous property with plenty of deer bed areas. This hunting paradise also has one acre with utilities to build your weekend hunting camp.

<u>Directions from the Intersection of Hwy 8 & 61 in Cleveland, MS:</u> Travel East on Hwy 8 for approximately 9.9 miles. Turn right onto Blaine Rd and in 1.6 miles turn right onto Bright Road. The destination is on the right in 0.9 miles.



Call me today!

ANTHONY STEEN, REALTOR ®Anthony@TomSmithLand.com
662.441.2500 office | 662.645.5151 cell







ANTHONY STEEN, REALTOR ® Anthony@TomSmithLand.com 662.441.2500 office | 662.645.5151 cell





AERIAL MAP

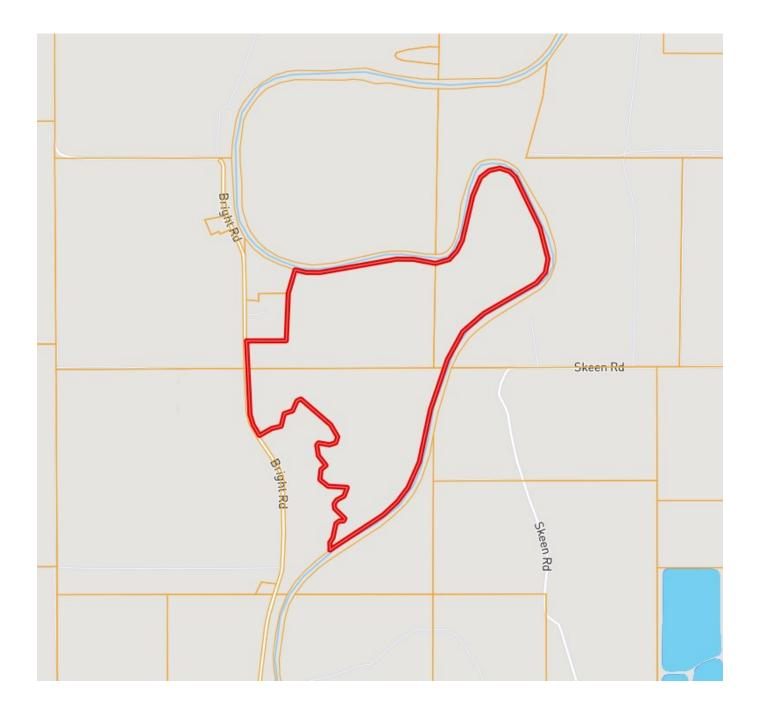
Click for Interactive Map



LändReport 2011-2021



Expect More. Get More.



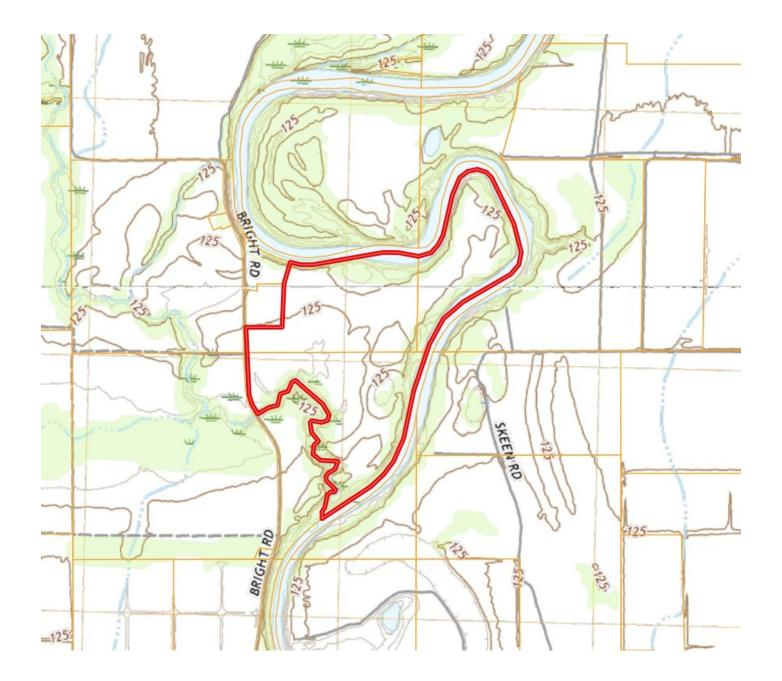
OWNERSHIP MAP



2011-2021

ANTHONY STEEN, REALTOR ® Anthony@TomSmithLand.com 662.441.2500 office | 662.645.5151 cell



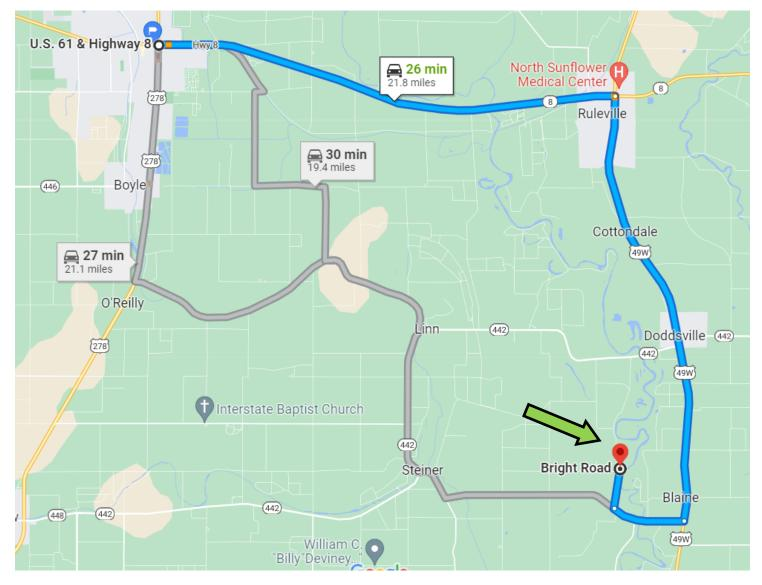


TOPO MAP

ANTHONY STEEN, REALTOR ® Anthony@TomSmithLand.com 662.441.2500 office | 662.645.5151 cell







DIRECTIONAL MAP

Directions from the Intersection of Hwy 8 & 61 in Cleveland, MS: Travel East on Hwy 8 for approximately 9.9 miles. Turn right onto Blaine Rd and in 1.6 miles turn right onto Bright Road. The destination is on the right in 0.9 miles. Click for Google Map



ANTHONY STEEN, REALTOR
Anthony@TomSmithLand.com
662.441.2500 office | 662.645.5151 cell

