34+/- Acres Of Opportunity Webster County, MS



This 34+/- acre property is located 4 miles West of Eupora, Mississippi, in the Grady community. The property consists of 33 +/- acres of one year old cutover and a one-acre homesite. This property features paved road frontage on Grady Road. Utilities include Tomnolen Water Association and Natchez Trace EPA. This property would be a great place to build that dream home and have plenty of extra room for recreational activities. For more information or to schedule a showing, call Harper Day today!

<u>Directions from the intersection of Hwy 82 and Hwy 9 in Eupora, MS:</u> Travel West on Hwy 82 for 3.1 miles. Turn slightly right onto Grady Road and travel 0.8 miles. The property will be on your left. Property address is 3272 Grady Road in Eupora, Mississippi.



Call me today!

HARPER DAY, REALTOR *
Harper@TomSmithLand.com
662.268.6333 office | 662.694.9751 cell









HARPER DAY, REALTOR *
Harper@TomSmithLand.com
662.268.6333 office | 662.694.9751 cell













HARPER DAY, REALTOR *
Harper@TomSmithLand.com
662.268.6333 office | 662.694.9751 cell









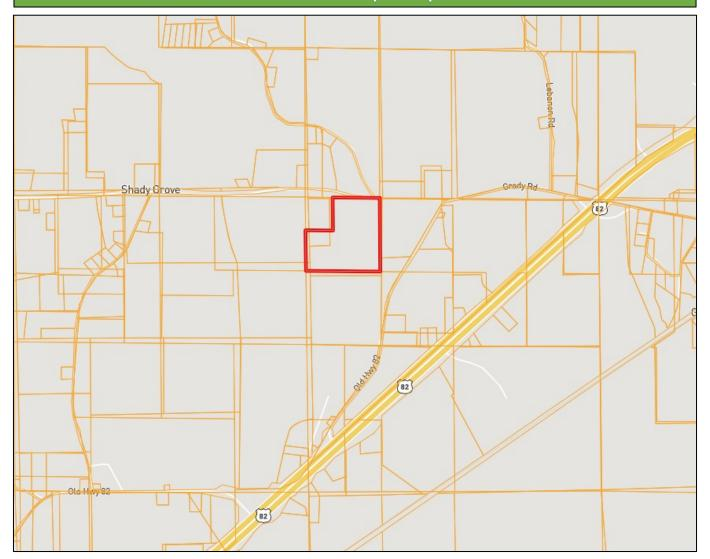




HARPER DAY, REALTOR *
Harper@TomSmithLand.com
662.268.6333 office | 662.694.9751 cell



Ownership Map





Call me today!

HARPER DAY, REALTOR *
Harper@TomSmithLand.com
662.268.6333 office | 662.694.9751 cell



Aerial Map

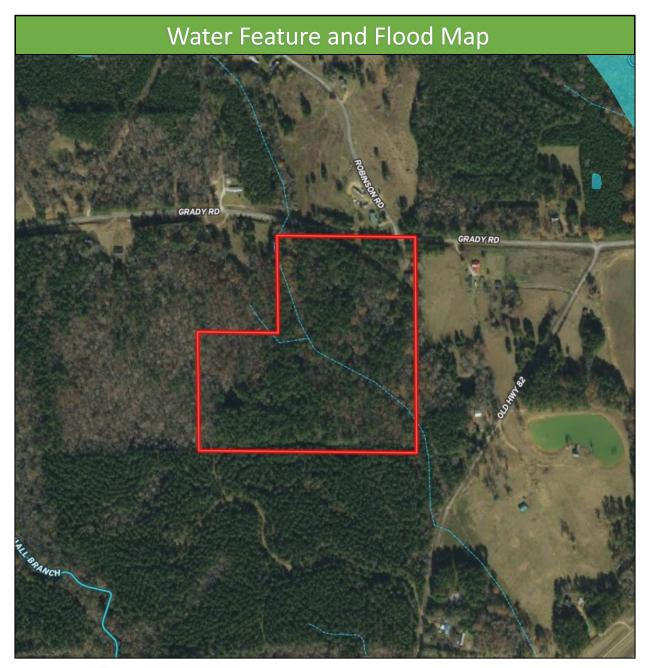




Call me today!

HARPER DAY, REALTOR *
Harper@TomSmithLand.com
662.268.6333 office | 662.694.9751 cell



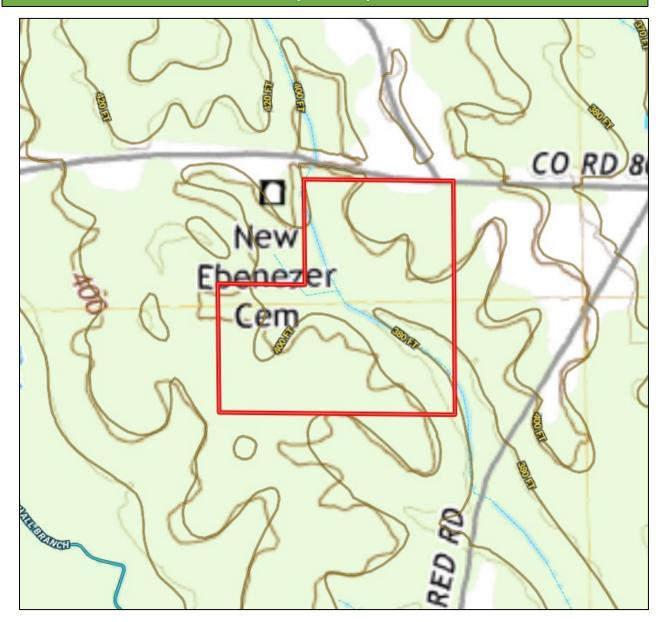




HARPER DAY, REALTOR *
Harper@TomSmithLand.com
662.268.6333 office | 662.694.9751 cell



Topo Map

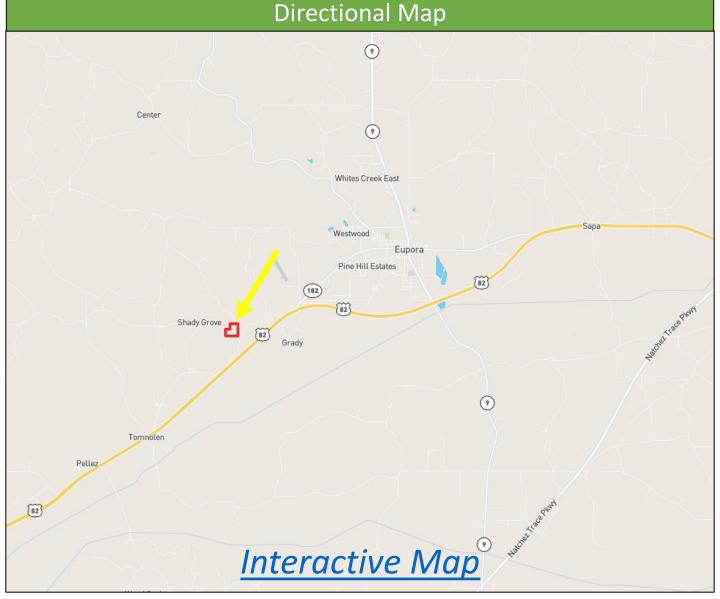




Call me today!

HARPER DAY, REALTOR *
Harper@TomSmithLand.com
662.268.6333 office | 662.694.9751 cell





Directions from the intersection of Hwy 82 and Hwy 9 in Eupora, MS:

Travel West on Hwy 82 for 3.1 miles. Turn slightly right onto Grady Road and travel 0.8 miles. The property will be on your left.

