

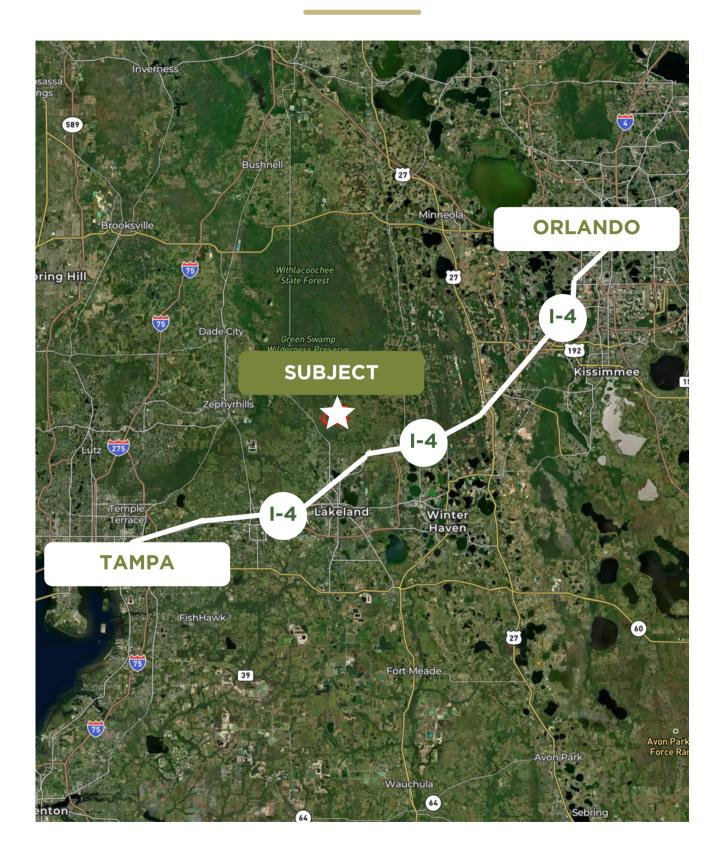
JEH RANCH 2864+/- ACRES Lakeland, FL \$22,912,000



Ben Crosby, ALC, CCIM 863-412-8977 BEN@CROSBYDIRT.COM

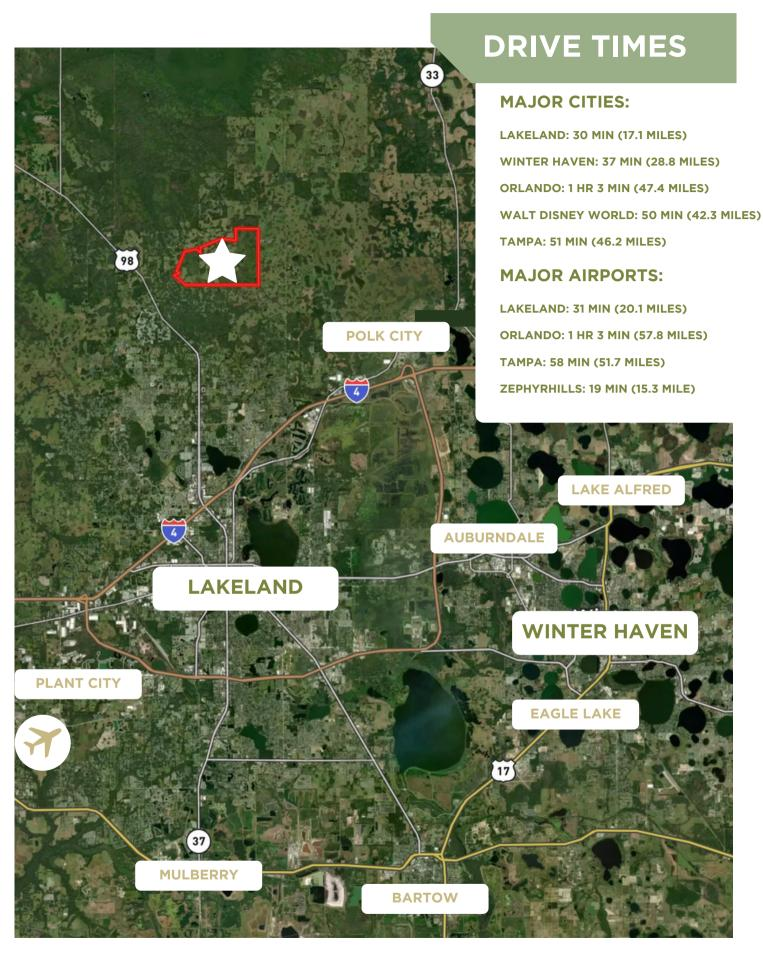


MAP



Ben Crosby, ALC, CCIM 863-412-8977 BEN@CROSBYDIRT.COM

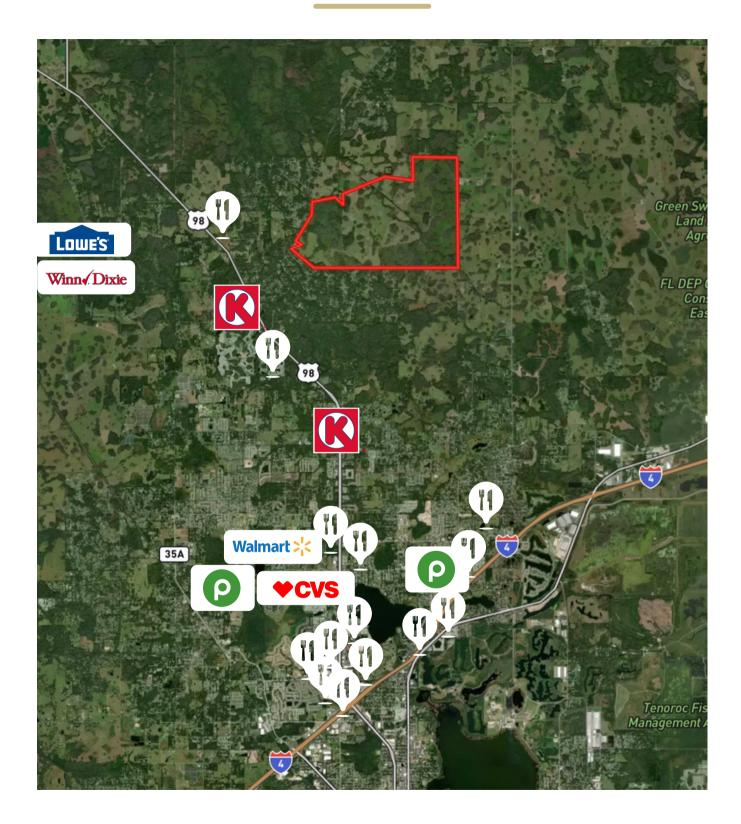




Ben Crosby, ALC, CCIM 863-412-8977 BEN@CROSBYDIRT.COM



RETAILER MAP



Ben Crosby, ALC, CCIM 863-412-8977 BEN@CROSBYDIRT.COM



DESCRIPTION

J E H Ranch is approximately a 2864 acre working cattle ranch located 5 miles North of Lakeland, Florida, The ranch has approximately 1000 acres of improved pastures for grazing and hay production with the remaining 1800 + acres in it's native state. The ranch is home to whitetail deer, wild Osceola turkeys and many other types of wildlife native to West Central Florida. The offering does not include any buildings but does have a small set of cattle working pens. There are several large diameter deep water wells located around the improved pastures. The ranch has a perpetual "conservation easement" over it which prevents intense development. The CE permits a total of 9 homesites with a minimum acreage of 100 acres per new homesite. There is approximately one half mile of frontage on Rock Ridge Road which is a paved collector owned and maintained by Polk County. Historic uses have been cattle production, timber production, sodseed production and watermelon farming. The CF allows those historic uses perpetually with the exception of "row crop" production. The CE also allows an additional 200 acres of the native range to be converted to improved pastures if desired. The ranch is one of the few remaining large tracts in private ownership in this part of West Central Florida.

HIGHLIGHTS

- 2,864+/- Acres
- 1,000+/- Acres Pasture
- 1,800+/- Acres Native State
- Abundant Wildlife
- Perpetual Conservation Easement Allowing 9 (100+/- Acre) Homesites
- 1+ Mile Rockridge Road Frontage N of Lakeland, FL
- Historic Use: Cattle, Timber, Sod & Seed Production

Ben Crosby, ALC, CCIM 863-412-8977 BEN@CROSBYDIRT.COM















Ben Crosby, ALC, CCIM 863-412-8977 BEN@CROSBYDIRT.COM





Ben Crosby, ALC, CCIM 863-412-8977 BEN@CROSBYDIRT.COM



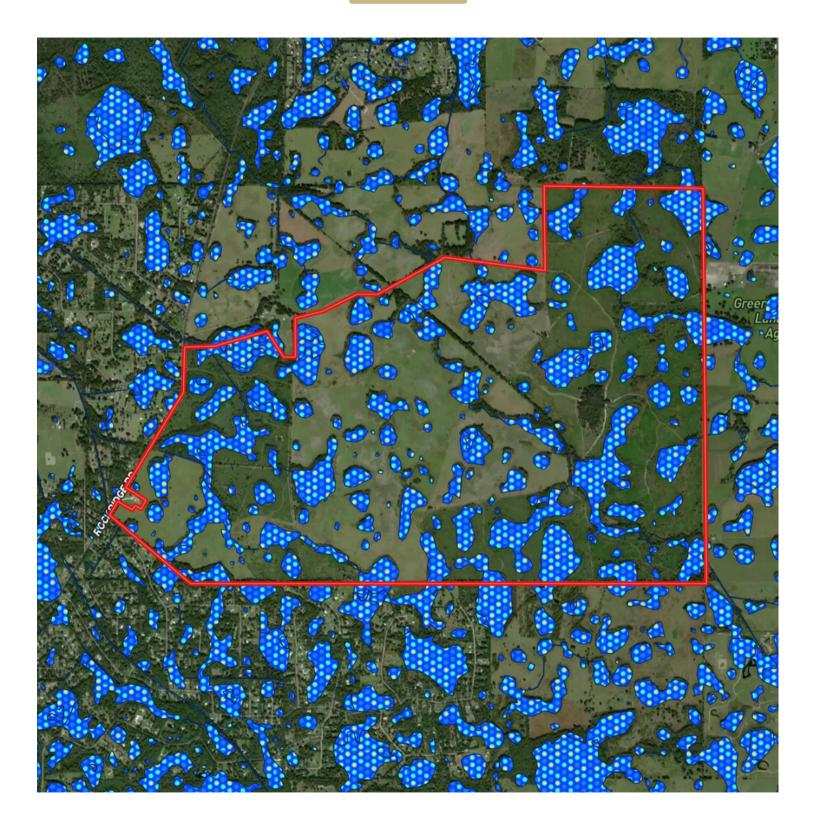
AERIAL MAP



Ben Crosby, ALC, CCIM 863-412-8977 BEN@CROSBYDIRT.COM




WETLANDS MAP



Ben Crosby, ALC, CCIM 863-412-8977 BEN@CROSBYDIRT.COM



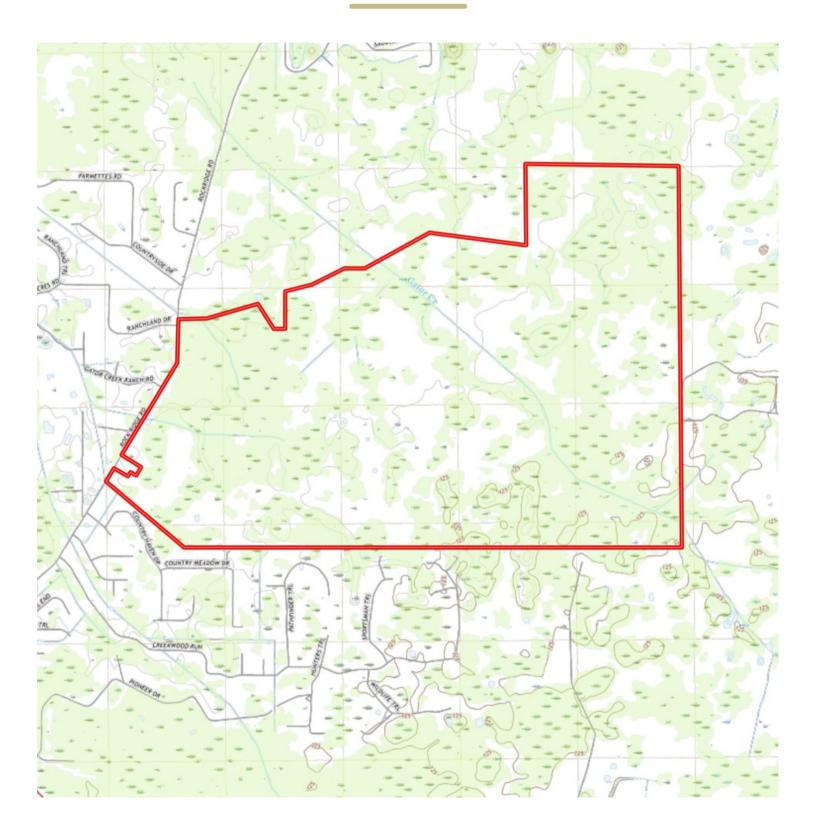
FLOODPLAINS MAP



Ben Crosby, ALC, CCIM 863-412-8977 BEN@CROSBYDIRT.COM



TOPOGRAPHY MAP



Ben Crosby, ALC, CCIM 863-412-8977 BEN@CROSBYDIRT.COM



SOILS MAP



Boundary 🗋 2863.78 ac									
CODE	DESCRIPTION	ACRES	%	СЫ	NCCPI	CAP 😯			
7	Pomona fine sand	1113.77	38.89%		34	4w (9		
17	Smyrna and Myakka fine sands	685.05	23.92%		34	4w (9		
33	Holopaw fine sand, frequently ponded, 0 to 1 percent slopes	433.3	15.13%		4	7w (9		
32	Kaliga muck, frequently ponded, 0 to 1 percent slopes	312.28	10.9%		6	7w (9		
19	Floridana mucky fine sand, frequently ponded, 0 to 1 percent slopes	137.93	4.82%		5	7w (9		
36	Basinger mucky fine sand, frequently ponded, 0 to 1 percent slopes	44.56	1.56%	-	4	7w (9		

23	Ona-Ona, wet, fi sand, 0 to 2 perc slopes		34.95	1.22%		33	3w	0
87	Basinger fine sar to 2 percent slop		24.97	0.87%		22	4w	0
25	Placid and Myak fine sands, depressional	ka	23.38	0.82%		7	7w	0
13	Samsula muck, frequently ponde to 1 percent slop		22.63	0.79%		5	7w	Ø
40	Wauchula fine sa	and	20.49	0.72%		43	3w	0
74	Narcoossee sand	ł	6.84	0.24%		28	3w	0
21	Immokalee sand		2.65	0.09%		32	4w	0
82	Felda fine sand, percent slopes, frequently flood		1.12	0.04%		20	5w	Ø
Tot	als	0 CPI		24.02 NC	CPI		5 0	Cap.
2863.78	8 ac 🚯	Average		Averag	e		Ave	rage

Ben Crosby, ALC, CCIM 863-412-8977 BEN@CROSBYDIRT.COM

