Hunting Tract 32.9± Acres in Covington County, MS



This 32.9± acre recreational tract in Covington County, MS, is conveniently accessible from Highway 84. Over several years, the land has undergone natural regeneration, forming excellent wildlife bedding spots. It also features multiple areas suitable for food plots and is intersected by two right-of-ways for power and pipelines, making deer spotting hassle-free. With water and electricity nearby and road frontage along Hwy 84, this property offers development potential. Contact Mike Odom to schedule a tour today!

<u>Directions from Hwy 49 and Hwy 84 in Collins, MS</u>: Turn west onto Highway 84 and travel 9.1 miles. Turn right onto Ethel Road. After .2 miles, the property will be on the right. <u>GOOGLE MAP</u> LINK











Office: 601.898.2772 Cell: 601.927.5018 MikeOdom@TomSmithLand.com



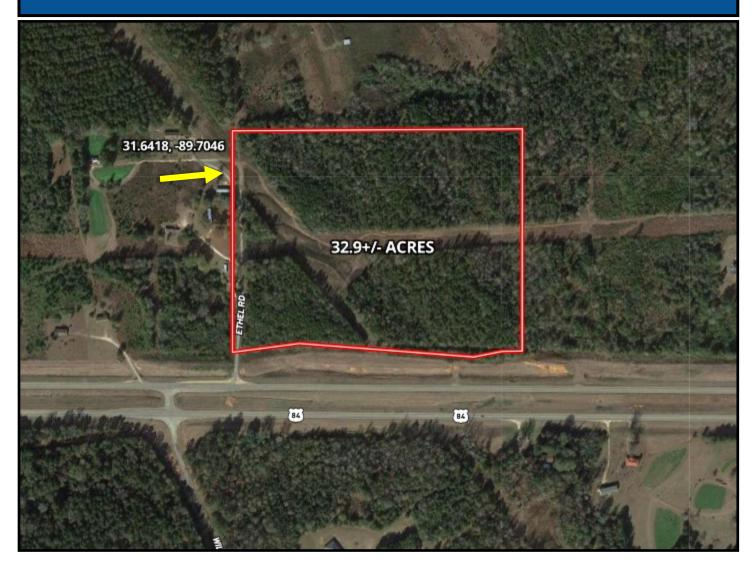








Aerial Map



Click Here for an Interactive Map

MIKE **ODOM**

REALTOR®

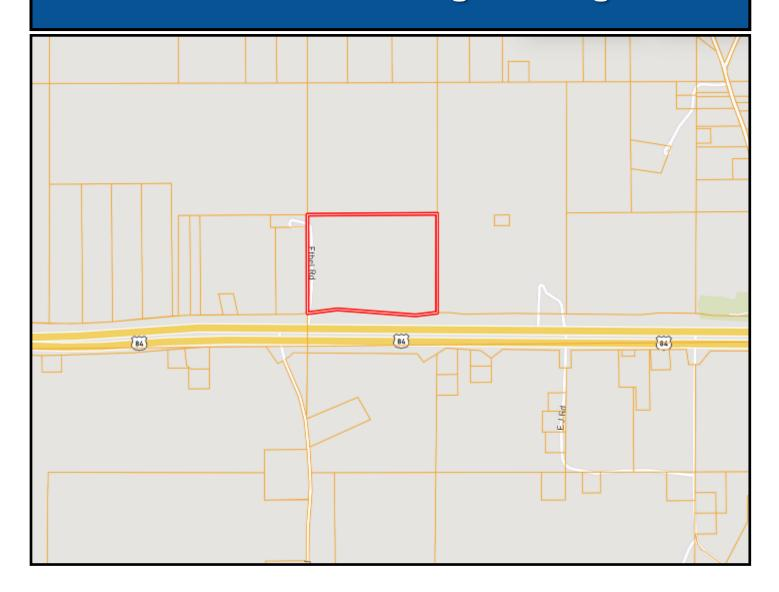
Office: 601.898.2772 Cell: 601.927.5018

MikeOdom@TomSmithLand.com





Ownership Map



MIKE **ODOM**

REALTOR®

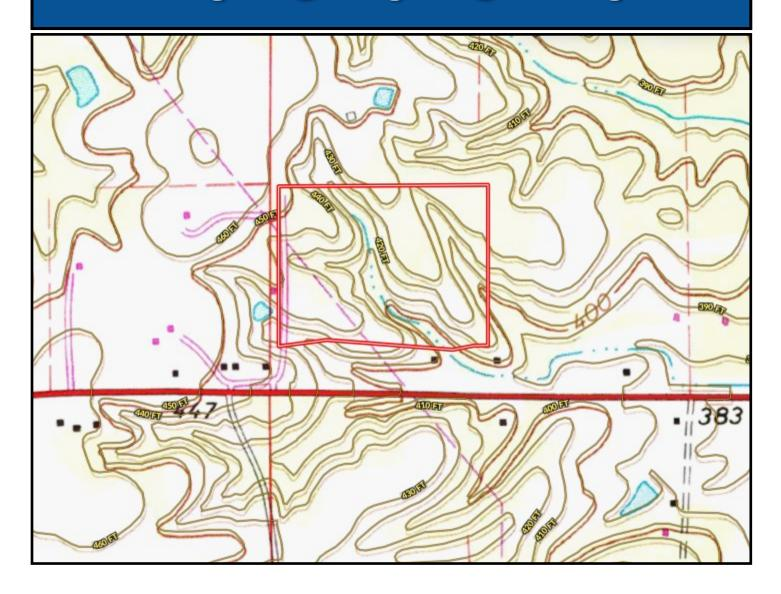
Office: 601.898.2772 Cell: 601.927.5018

MikeOdom@TomSmithLand.com





Topography Map



MIKE **ODOM**

REALTOR®

Office: 601.898.2772 Cell: 601.927.5018 MikeOdom@TomSmithLand.com





Soil Map



SOIL CODE	SOIL DESCRIPTION	ACRES	%	CPI	NCCPI	CAP
RsB2	Ruston fine sandy loam, 2 to 5 percent slopes, moderately eroded	11.75	38.98	0	57	2e
RsE2	Ruston fine sandy loam, 12 to 17 percent slopes, eroded (smithdale)	8.46	28.07	0	50	6e
RsE	Ruston fine sandy loam, 12 to 17 percent slopes (smithdale)	6.32	20.97	0	53	6e
OrB	Ora fine sandy loam, 2 to 5 percent slopes	2.53	8.39	0	50	2e
RsD2	Ruston fine sandy loam, 8 to 12 percent slopes, eroded (smithdale)	1.08	3.58	0	53	4e

MIKE **ODOM**

REALTOR®

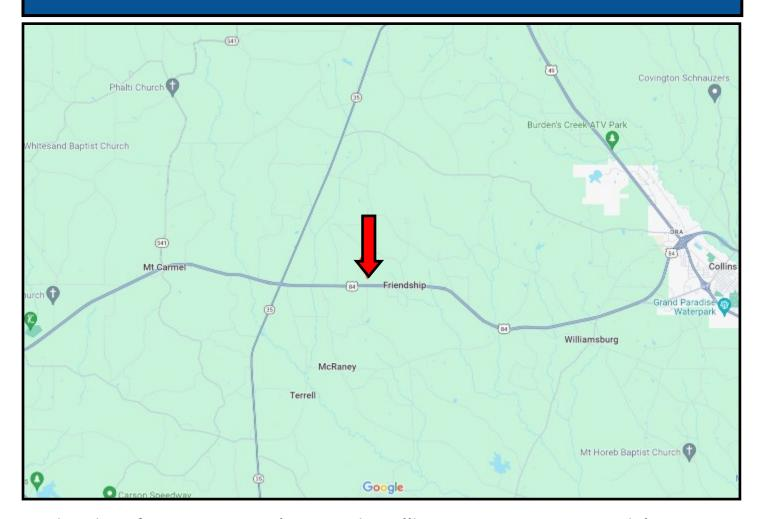
Office: 601.898.2772 Cell: 601.927.5018

MikeOdom@TomSmithLand.com





Directional Map



<u>Directions from Hwy 49 and Hwy 84 in Collins, MS</u>: Turn west onto Highway 84 and travel 9.1 miles. Turn right onto Ethel Road. After .2 miles, the property will be on the right. <u>GOOGLE MAP LINK</u>

