## **3.6+/- Acres of WRP in** Carroll County, MS





#### Address: 43713 Highway 430 Vaiden, MS 39176

Are you looking for a campsite? Look at these 3.6+/- acres located only 9.2 miles from Vaiden, MS, in Carroll County This tract is at the entrance to Top Ten Hunting Club, where there are other camp units. There is a mobile home, with a front porch on the property that needs some TLC, but could be used as a nice campsite. There is a road that splits the property and is easily accessible. There is also a metal Conex storage container to store your hunting supplies. Call me to view this property.

<u>Directions from the intersection of Hwy 55 and Hwy 30 in Vaiden, MS:</u> Travel west on Hwy 35 towards Old Hwy 430 for 0.5 miles. Turn left onto Hwy 430 and in 6.6 miles, the destination is on the left.

<u>Directions from the intersection of Hwy 82 and Hwy 35 in Carrolton, MS</u>: Travel East on Hwy 82 for approximately 1.5 miles, turn right onto Hwy 35. In 11.2 miles, turn right on to Pierce Rd, continue for 3.2 miles and turn right onto Hwy 430. In 2.6 miles the destination is on the left.





Call me today!

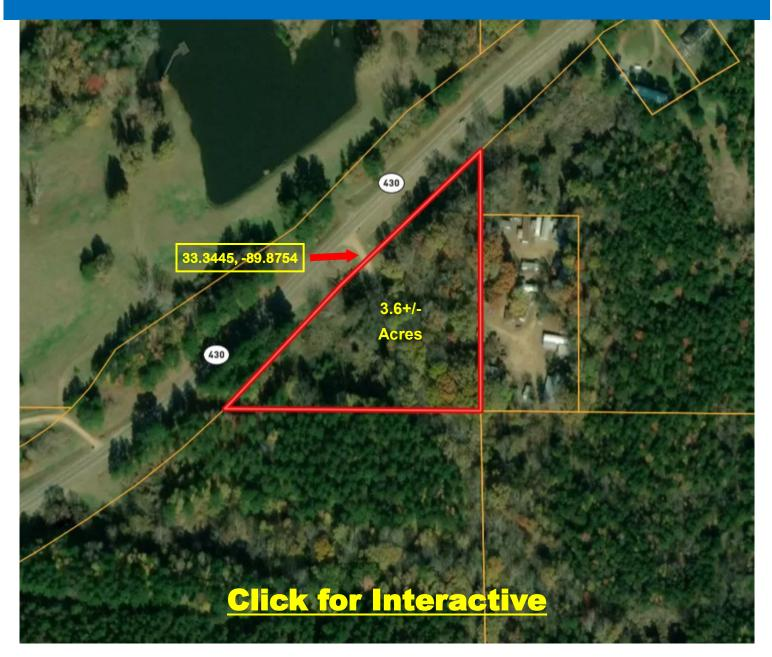


BRUCE WEST, REALTOR® Bruce@TomSmithLand.com 662.441.2500 office | 662.873.3007 cell



TomSmithLandandHomes.com

## **AERIAL MAP**



Call me today!



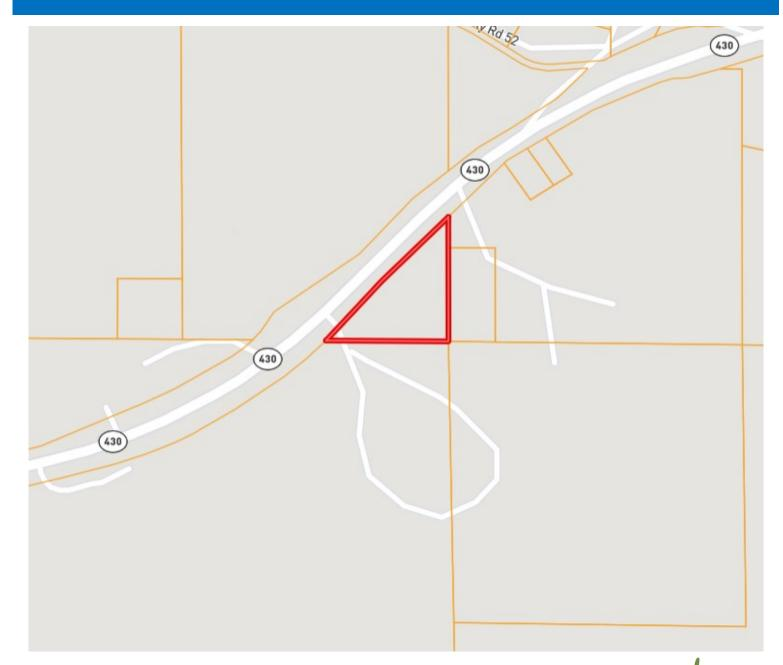
LändRepor 2011-2022

BEST



TomSmithLandandHomes.com

# **OWNERSHIP MAP**



Call me today!

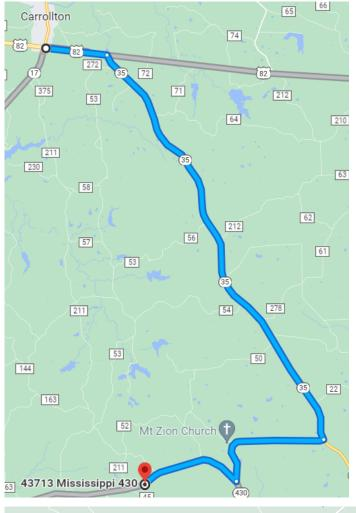


LändRepor 2011-2022

BEST



TomSmithLandandHomes.com



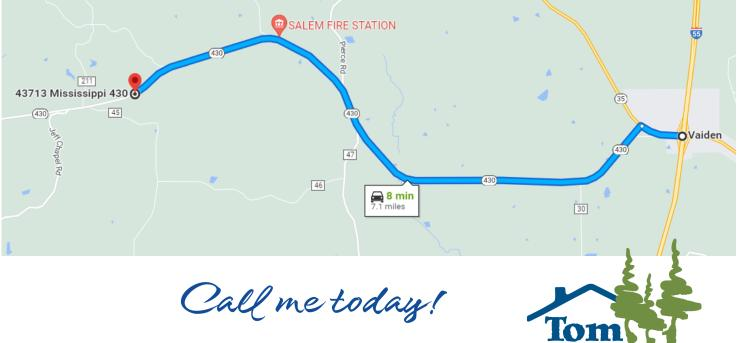
### **DIRECTIONAL MAP**

#### Address: 43713 Highway 430 Vaiden, MS 39176

Directions from the intersection of Hwy 55 and Hwy 30 in Vaiden, MS: Travel west on Hwy 35 towards Old Hwy 430 for 0.5 miles. Turn left onto Hwy 430 and in 6.6 miles the destination is on the left. <u>Click for Google Maps.</u>

Directions from the intersection of Hwy 82 and Hwy 35 in Carrolton, MS: Travel East on Hwy 82 for approximately 1.5 miles, turn right onto Hwy 35. In 11.2 miles turn right on to Pierce Rd, continue for 3.2 miles and turn right onto Hwy 430. In 2.6 miles the destination is on the left. <u>Click for Google</u> Maps.

Expect More. Get More.





BRUCE WEST, REALTOR® Bruce@TomSmithLand.com 662.441.2500 office | 662.873.3007 cell

### TomSmithLandandHomes.com