

4.2 ACRE HORSESHOE DRIVE INDUSTRIAL PARCEL

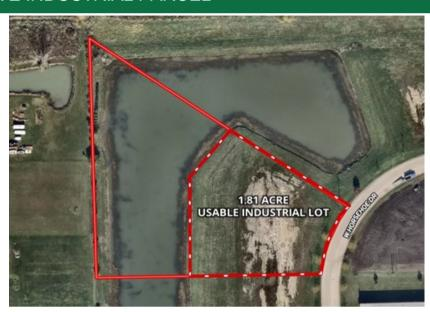
12600 W Horseshoe Drive New Lenox IL 60451

For more information contact:

Mark Goodwin 1-815-741-2226 mgoodwin@bigfarms.com

Goodwin & Associates Real Estate, LLC is an AGENT of the SELLERS.





County: Will

Township: New Lenox Township

Gross Land Area: 4.2 Acres with 1.81 useable acres or 78,843 SQ. FT

Property Type: Vacant Industrial Parcel Possible Uses: Industrial or office

Total Investment: \$295,665.00

Unit Price: \$3.73 per Sq' on the usable acres

Buildings: There are no buildings on this parcel

Utilities: Utilities are at the site
Zoning: I-1 Limited Industrial Use



Hard to find industrial lot. There are 1.81 acres of this parcel buildable. The balance is detention pond. Bring your fishing pole. This 4.2 acre flat parcel is located in south New Lenox on Horseshoe Drive just east of Schoolhouse Road. 1.81 acres of parcel is ready for a building with other industrial buildings already in and around this parcel.



4.2 Acre Horseshoe Drive Industrial Parcel

12600 W Horseshoe Drive New Lenox IL 60451

www.bigfarms.com

LISTING DETAILS

GENERAL INFORMATION

Listing Name: 4.2 Acre Horseshoe Drive Industrial Parcel

15-08-25-104-002-0000 Tax ID Number/APN: Possible Uses: Industrial or office

Zoning: I-1 in the village of New Lenox. (Limited Industrial District)

AREA & LOCATION

School District: New Lenox School District 122

Lincoln Way Community High School District 210

Location Description: This 4.2 acre parcel is located in the southern part of New Lenox .25 miles east of Schoolhouse

Road.

Site Description: The front 1.81 acres of this parcel is flat with the remaining 2.39 acres sloping from east to west

approximately 6' into the detention pond.

Side of Street: The 4.2 acre parcel is located on the west side of Horseshoe Drive. **Highway Access:** I-80 is 4.5 miles to the north and west of this 4.2 acre parcel.

The road is asphalt/blacktop Road Type:

Schoolhouse road has over 10600 cars going by daily. **Property Visibility:**

The largest near by street is Schoolhouse road which is less than .25 miles to the west. Laraway **Largest Nearby Street:**

road is 1 mile south and Rt. 30 is 1.4 miles north.

There are Metra train stations located in New Lenox at Cedar and Rt 30 (3.2 miles); Laraway Road Transportation:

(2.6 Miles)

LAND RELATED

Lot Frontage (Feet): The 4.2 acre parcel is pie shaped with the Horseshoe frontage being 169 feet (east side), the west

side is 534 feet

Lot Depth: The 1.8 acre buildable area is pie shaped. The lot is approximately 322 feet deep.

Buildings: There are no buildings on this parcel.

Zoning Description: New Lenox website has details of permitted uses. Broker has PDF of listed items. Call the office. Flood Plain or Wetlands:

This property is free of wetlands or FEMA Flood Zones. See the brochure map section for the

wetland map.

Topography: This parcel is relatively flat on the east and slopes from approximately the 310' mark to the west.

Greater detail can be found in the map section of the brochure on the Contour, Hillshade and

Topography maps.

Available Utilities: All Utilities are available at the site.

FINANCIALS

Finance Data Year: 2020 taxes paid in 2021.

Real Estate Taxes: A total of \$3943.86 were paid in 2021 for 2020 taxes. **Investment Amount:** \$295,665 is the total investment for this buildable lot.

LOCATION

Address: 12600 W. Horseshoe Drive,

New Lenox, IL 60451

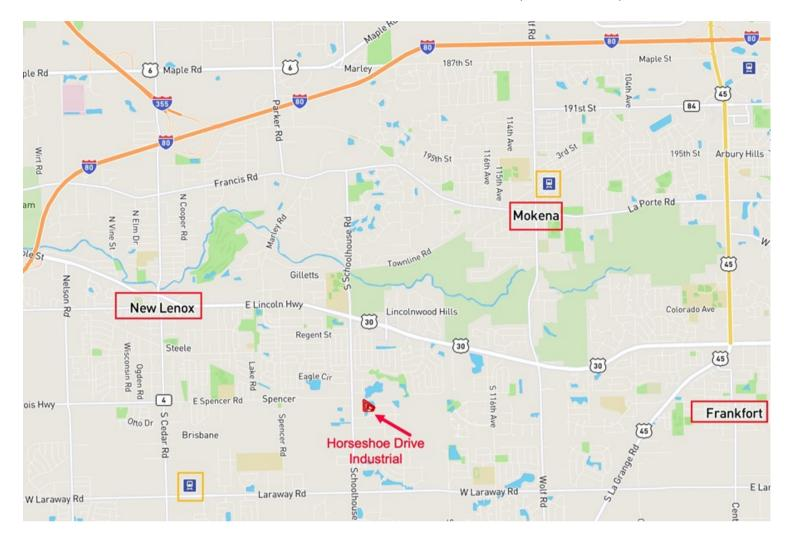
County: Will County



Mark Goodwin Phone: 815-741-2226 mgoodwin@bigfarms.com



ROADWAYS MAP 4.2 ACRE HORSESHOE DRIVE INDUSTRIAL PARCEL, NEW LENOX, WILL COUNTY







AERIAL MAP 4.2 ACRE HORSESHOE DRIVE INDUSTRIAL PARCEL, NEW LENOX, WILL COUNTY

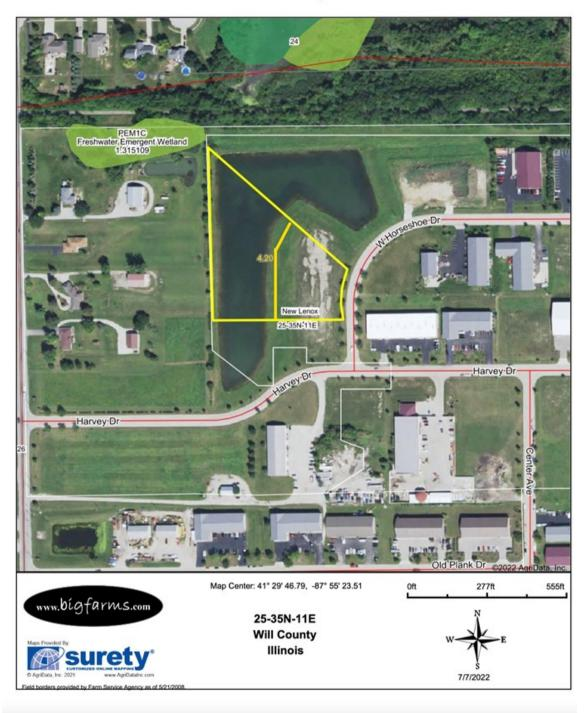






FSA MAP 4.2 ACRE HORSESHOE DRIVE INDUSTRIAL PARCEL, NEW LENOX, WILL COUNTY

Aerial Map








TOPOGRAPHY MAP 4.2 ACRE HORSESHOE DRIVE INDUSTRIAL PARCEL, NEW LENOX, WILL COUNTY

Topography Map



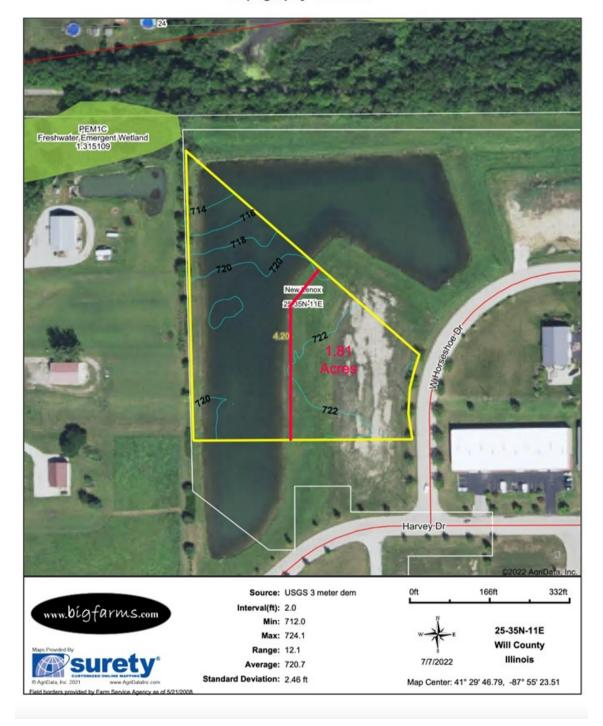


Mark Goodwin Phone: 815-741-2226 mgoodwin@bigfarms.com



CONTOUR MAP 4.2 ACRE HORSESHOE DRIVE INDUSTRIAL PARCEL, NEW LENOX, WILL COUNTY

Topography Contours

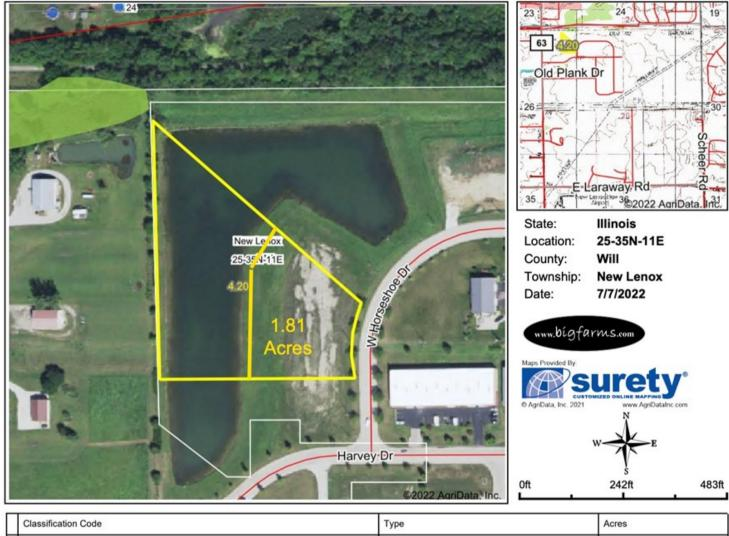






WETLAND MAP 4.2 ACRE HORSESHOE DRIVE INDUSTRIAL PARCEL, NEW LENOX, WILL COUNTY

Wetlands Map



Classification Code Type Acres

Total Acres

0.00

Data Source: National Wetlands Inventory website. U.S. Dol, Fish and Wildlife Service, Washington, D.C. http://www.fws.gov/wetlands/





MARK GOODWIN PROFESSIONAL BIOGRAPHY

Goodwin & Associates Real Estate, LLC is an experienced Illinois land brokerage firm located in Shorewood, Illinois. We specialize in vacant land sales including farmland and commercial/residential development land. Managing Illinois Land Broker and owner, Mark Goodwin, has extensive background in both agriculture and Real Estate, which provides him the knowledge to effectively negotiate and close transactions.

Since 1996, Mark Goodwin has successfully provided brokerage services to landowners throughout the Midwest earning him the title of Accredited Land Consultant, (ALC) designated by the Realtors Land Institute. Throughout his life experiences Mark has acquired a unique background of understanding both the agricultural side of land sales as well as the development side and has made numerous valuable contacts with land owners, brokers and developers. Mark was awarded Illinois Land Broker of the Year in 2011 by the Illinois RLI Chapter.



AGENCY DISCLOSURE

Goodwin & Associates Real Estate, LLC has previously entered into an agreement with a client to provide certain real estate Illinois brokerage services through a Broker Associate who acts as that client's designated agent. As a result, **Broker Associate will not be acting as your agent but as agent of the seller**.

DISCLAIMER

These materials were prepared by Goodwin & Associates Real Estate, LLC, and contain selected information pertaining to the Property, and do not purport to be all-inclusive or to contain all of the information which prospective investors or users may desire. Additional information and an opportunity to inspect the Property will be made available upon request. Neither the Owner nor Goodwin & Associates Real Estate, LLC, nor any of their respective directors, officers, employees, shareholders or affiliates have made any representation or warranty, express or implied, as to the accuracy or completeness of this Presentation of any of its contents, and no legal commitment or obligation shall arise by reason of the Presentation or its contents. While we obtained the information above from sources we believe to be reliable, we have not verified the occupancy and make no guaranty, warranty or representation about it. It is submitted subject to the possibility of errors, corrections, change of price, or withdrawal without notice. If we have included projections, opinions, assumptions, or estimates they are for the purpose of example only, and may not represent current or future performance of the property. You, your tax, and legal advisers should conduct your own investigations of the property and the transaction.



Mark Goodwin Phone: 815-741-2226 mgoodwin@bigfarms.com