# FOR SALE MELCHER IRRIGATED FARM

478.78 Deeded Acres Near Holly, CO



This farm has great access via State Highway 89 and all-weather county-maintained roads. There is 3-phase power on the 3 sides. Soils are some of the highest producing capabilities in the area which stands behind the high yields seen on this property. If not the, this is one of the cleanest noxious weed free farms in the area.





## **Melcher Farm information**

**Location:** From Holly, CO 13.5 miles South on State Highway 89. The East side borders the Hwy and all-weather county roads P & R on the South and North

Size: 478.78 Deeded Acres

372 Sprinkler Irrigated 99.46 Dry Cropland

7.32 Other

Water: Three irrigation wells located in the Southern High

Plains Water District


Permit # 17901-FP • 80 GPM – Depth 460 ft. Permit # 17906-FP • 150 GPM – Depth 525 ft. Permit # 17907-FP • 400 GPM+ – Depth 525 ft.

Soils: See Soils Map

Irrigation System: 2013, 15 tower Valley polylined sprinkler with GPS guidance system which AgSense monitors. The system operates efficiently with 6psi regulators. The sprinkler, system booster pump and generator are driven by an 8.1 ci en-

gine. For improved efficiency the booster pump has a VFD. This generator also powers the nearby submergible irrigation pump. The second submersible pump is powered by a generator driven by a 4-cylinder engine. The third irrigation well is a turbine pump driven via an 8.8 ci engine. All engines are PSI (Power Solutions Inc) engineered and run-on natural gas. The underground pipeline system connects all wells into a central system.

FSA Data			T-Yields	
Crop	Basis	Yield*	Irrigated Corn	197 bu.
Corn	224.0	169	Non Irrigated Corn	54 bu.
Wheat	202.5	70	Irrigated Wheat	89 bu.
Grain Sorghum	6	76	Non Irrigated Wheat	50 bu.
Sunflowers	4.6	723	Irrigated Grain Sorghum	71 bu.
* These are combin	ation dryland a	Non Irrigated Sorghum	33 bu.	





Minerals: All Sellers Interest -100%

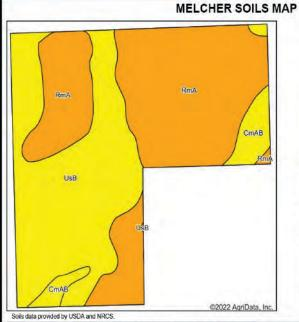
Taxes: \$1,619.14 - 2021

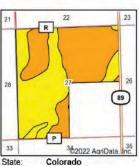
Price: \$1,600,000

Was \$1,900,000









State: Colorado
County: Prowers
Location: 27-25S-42W
Township: Two Butte Creek
Acres: 478.48

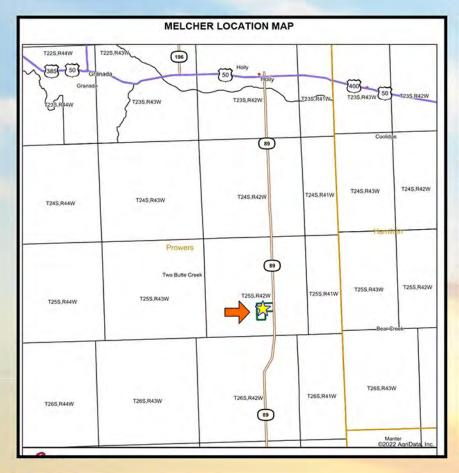
Date: 8/16/2022


RUIKSHANK
PEALTY



Code	Soil Description	Acres	Percent of field	Non-Irr Class Legend	Non-Irr Class			Com Irrigated Bu	Grain sorghum Bu	Grain sorghum Irrigated Bu	Winter wheat Bu	Winter wheat Irrigated Bu	NCCPI Com	NCCPI Small Grains
RmA	Richfield silt loam, 0 to 1 percent slopes	249.18	52.1%		Illc	lle	6	140	28	130	28	50	16	27
UsB	Ulysses silt loam, 0 to 3 percent slopes	203.15	42.5%		IVc	IIIe	5	130	26	110	22	50	14	23
CmAB	Colby silt loam, 0 to 3 percent slopes	26.15	5.5%		IVc	IIIe	4	120	15	90	14	55	14	17
			Weighte	d Average	3.48	2.48	5.5	134.7	26.4	119.3	24.7	50.3	15	24.8









All information in this report is believed to be accurate and gathered from sources deemed to be reliable. However, Cruikshank Realty, Inc. and its agents assume no responsibility for any error, omission, or correction.

# **Aerial Map**



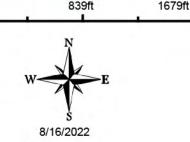


Surety

CUSTOMIZED ONLINE MAPPING

2021 WWW.AgriDatainc.com

27-25S-42W Prowers County Colorado

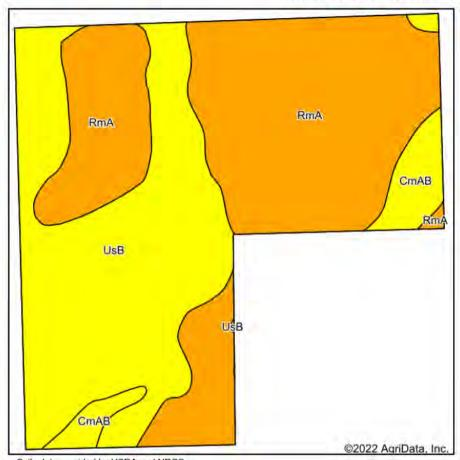


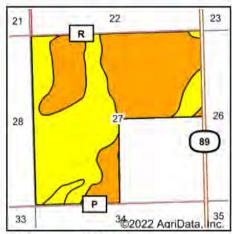
Field borders provided by Farm Service Agency as of 5/21/2008.

#### **MELCHER LOCATION MAP**



### **MELCHER SOILS MAP**





State: Colorado County: Prowers

Location: 27-25S-42W

Township: Two Butte Creek

Acres: 478.48 Date: 8/16/2022







Archi	ved Soils End	ing 2/5/	2014	Area Sym	bol: CO	099, Sc	il Area Vers	ion: 11						
Code	Soil Description	Acres	Percent of field	Non-Irr Class Legend	Non-Irr Class	Irr Class	Alfalfa hay Irrigated Tons	Corn Irrigated Bu	Grain sorghum Bu	Grain sorghum Irrigated Bu	Winter wheat Bu	Winter wheat Irrigated Bu	NCCPI Com	NCCPI Small Grains
RmA	Richfield silt loam, 0 to 1 percent slopes	249.18	52.1%		IIIc	lle	6	140	28	130	28	50	16	27
UsB	Ulysses silt loam, 0 to 3 percent slopes	203.15	42.5%		IVc	Ille	5	130	26	110	22	50	14	23
CmAB	Colby silt loam, 0 to 3 percent slopes	26.15	5.5%		IVc	Ille	4	120	15	90	14	55	14	17
			Weighte	d Average	3.48	2.48	5.5	134.7	26.4	119.3	24.7	50.3	15	24.8