
## 6.6+/- Acre Investment Tract In Sunflower County, MS



### 606 & 610 Marie Ave. Indianola, MS 38751

This dual parcel tract is a great investment/development opportunity in Sunflower County, MS, located just off Highway 82 in Indianola, MS. Two potential rental properties exist at 3,500 sq. ft. & 1,150 sq. ft., respectively, with a large barn available to utilize as well. City Water and sewer are available, as well as deeded easement access to the entire property. Currently zoned multi-family and ready for your creative endeavors! Call Emerson for your private showing today.

<u>Directions from the intersection of Hwy 49 and Hwy 82 in Indianola, MS:</u> Travel West on Hwy 82 for 1.5 miles, turn right onto Marie Ave and in 0.1 miles the destination is on the right. <u>Click for Google Map directions.</u>



EMERSON LOVELACE, REALTOR® Emerson@TomSmithLand.com 662.441.2500 office | 662.715.3302 cell



TomSmithLandandHomes.com

2011-2022

BROKERAGES













Call me today!

LindReport 2011-2022 MERICA'S BEST BROKERAGES EMERSON LOVELACE, REALTOR® Emerson@TomSmithLand.com 662.441.2500 office | 662.715.3302 cell



### TomSmithLandandHomes.com

## **AERIAL MAP**



### **Click for Interactive Map**

Call me today!

EMERSON LOVELACE, REALTOR® Emerson@TomSmithLand.com 662.441.2500 office | 662.715.3302 cell

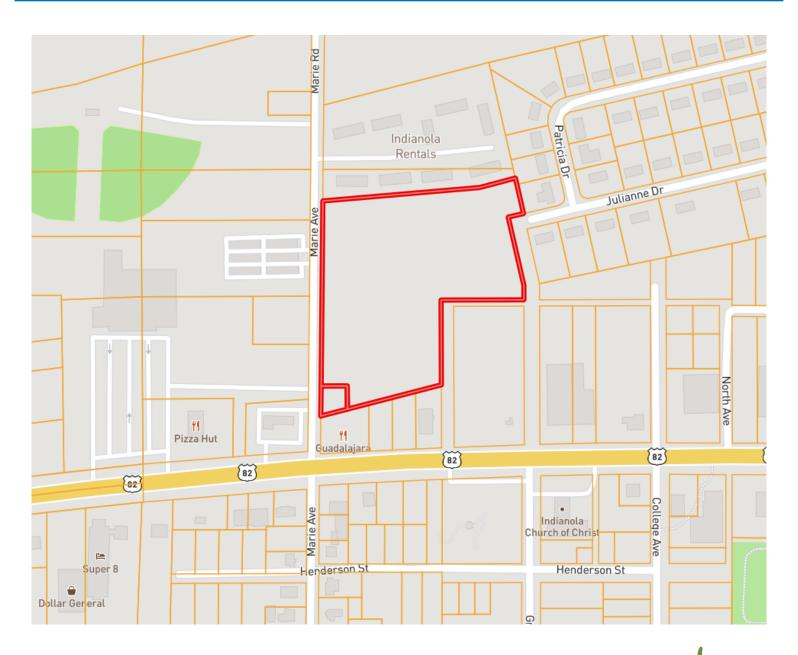
LändRepor 2011-2022

BEST



TomSmithLandandHomes.com

# **OWNERSHIP MAP**



Call me today!

EMERSON LOVELACE, REALTOR® Emerson@TomSmithLand.com 662.441.2500 office | 662.715.3302 cell

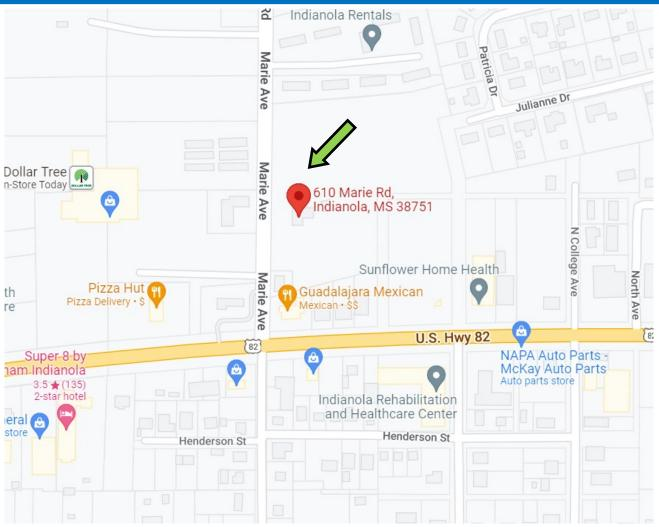
LändReport 2011-2022

BEST BROKERAGES





# DIRECTIONAL MAP



Address: 606 & 610 Marie Ave. Indianola, MS 38751

Directions from the intersection of Hwy 49 & Hwy 82 in Indianola, MS: Travel West on Hwy 82 for 1.5 miles, turn right onto Marie Ave and in 0.1 miles the destination is on the right. Click for Google Map directions.

