

78 AC BEECHER INDUSTRIAL

29753 S Racine Ave Beecher IL 60401

For more information contact:

Douglas W. Deininger, ALC 1-815-439-9245 doug@deininger-land.com

Goodwin & Associates Real Estate 1-815-741-2226 mgoodwin@bigfarms.com

Goodwin & Associates Real Estate, LLC is an AGENT of the SELLERS.



County: Will

Township: Washington
Gross Land Area: 78.5 Acres
Property Type: Vacant Farmland
Possible Uses: Industrial Development

Total Investment: \$3,100,000.00
Unit Price: \$39,490.45
Productivity Index (PI): 116.2
Buildings: No Buildings

Utilities: Electric Services, City Water Service, Access to City Sewer **Zoning:** A-1 Agriculture with Rezoning Options to I-1 or B-2





This 78 acre parcel is located in Beecher, IL off of S Racine Ave between W Church Rd and Miller St, with Union Pacific/CSX railway boarding the east of the parcel. While currently zoned agriculture, this site would be prime for, and rezoned for, industrial development and use.

The property has access to utilities such as on-site city water (10" looped main, capable of 600,000/day), on-site electric (3-phase), on-site natural gas (4" service), and city sewer access that can be connected to property (27" line located to the east of the parcel). The property is also served by a Class III truck route approximately half a mile from IL-1. IL-1 also connects to IL-394 three miles north of Beecher, and from this route, it is only 20 miles north to I-80, I-294, I-90, and I-94 just south of Chicago.



78 AC Beecher Industrial 29753 S Racine Ave Beecher IL 60401



LISTING DETAILS

GENERAL INFORMATION

Listing Name: 78 AC Beecher Industrial Tax ID Number/APN: 22-17-200-003-0000

Possible Uses: Industrial development with rail access

Zoning: Currently zoned A-1 Agriculture, but could be rezoned for I-1 Limited Industrial or B-3

AREA & LOCATION

Side of Street:

School District: Beecher Community Unit School District 200U

Location Description: This property sits less than 2 miles from the center of Beecher and IL State Route 1, and

approximately 10 miles east of Peotone and I-57.

Site Description: This parcel is currently used as farmland, but can be rezoned for industrial purposes. With utilities

on site or nearby and railway access, this property is prime for industrial development. This property sits east of S Racine Ave that runs along the west border of the parcel.

Highway Access:

IL State Route 1 is less than 2 miles from the property. I-57 is approximately 10 miles west.

Road Type:

Connecting road is Class III truck routes with asphalt, but could be Class I with improvement

Property Visibility: The property is fully visible from S Racine Ave.

Largest Nearby Street: The property sits off of S Racine Ave, which connects to Miller St, W Church Rd, and W Indiana

Ave/Peotone Beecher Rd.

Transportation: Property is 3 miles from I-394 with direct access to I-80/294. I-57 is approximately 10 miles away

from the property. There is also the University Park Metra Train Station approximately 12 miles away. Chicago Midway Airport is about 40 miles away, while O'Hare Airport is about 60 miles.

LAND RELATED

Lot Frontage (Feet): The property has about 1,325 feet of road frontage on the west side of the property off of S Racine

Ave.

Tillable Acres: Approximately 75.88 acres of the property is tillable.

Zoning Description: Currently zoned A-1 Agriculture.

Flood Plain or Wetlands: There are no flood plains or wetlands on this property.

Topography: The parcel is mostly flat. Greater detail can be seen on the topography, contours, and hillshade

maps in the brochure.

Soil Type: Beecher loam (298B)

Ashkum clay loam (232A) Ozuakee loam (530C2)

Available Utilities: 3 Phase Electric, City Water Service, Sewer available from Church Road

FINANCIALS

Finance Data Year: 2021 Taxes paid in 2022

Real Estate Taxes: 22-22-17-200-003-0000 (78.50 Acres) \$5,079.48

Investment Amount: Investment Amount is \$1,300,000.00 or \$39,490.45 per acre. Final sale price will be based on

surveyed acres.

LOCATION

Address: 29753 S Racine Ave, Beecher, IL 60401

County: Will County



78 AC Beecher Industrial 29753 S Racine Ave Beecher IL 60401

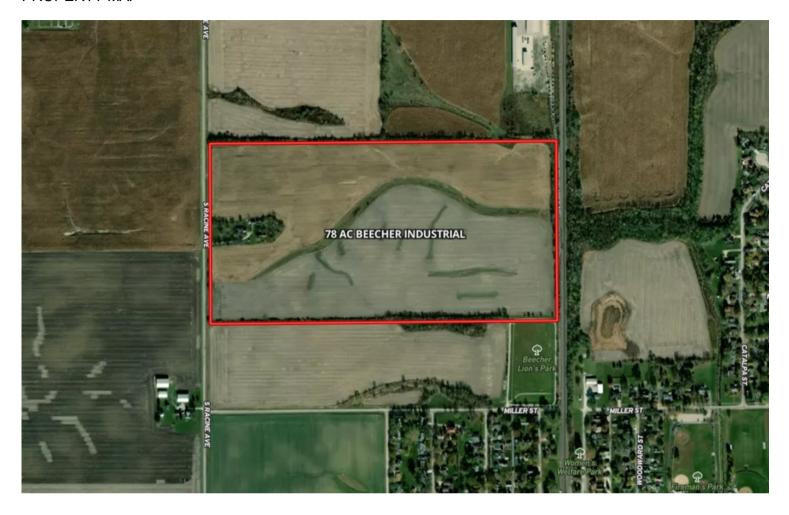
www.bigfarms.com

PROPERTY NOTES



www.bigfarms.com

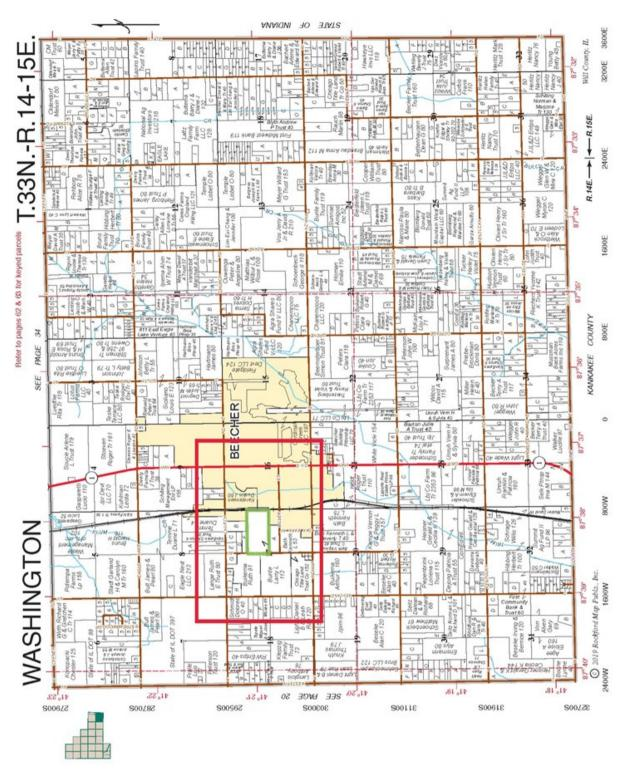
PROPERTY MAP







78 AC BEECHER INDUSTRIAL PLAT MAP



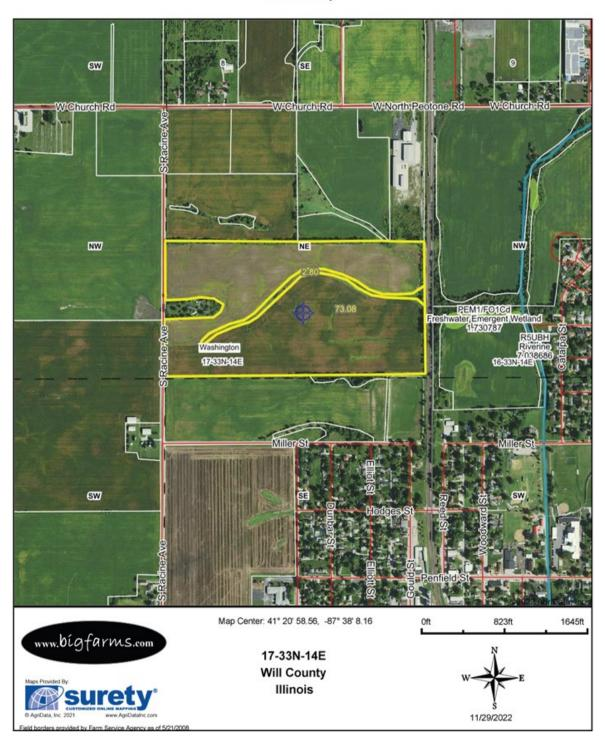
Plat Map reprinted with permission of Rockford Map Publishers, Inc.





78 AC BEECHER INDUSTRIAL FSA MAP

Aerial Map

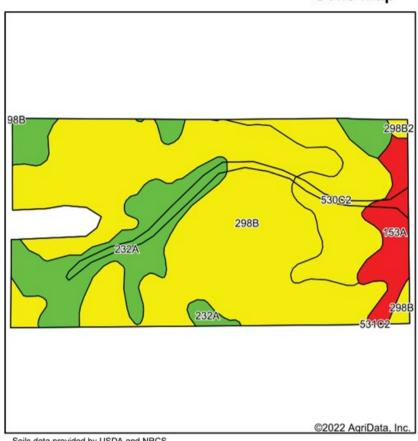


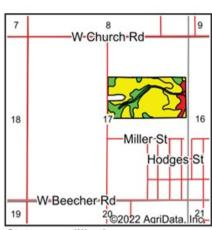




78 AC BEECHER INDUSTRIAL SOIL MAP

Soils Map





Illinois State: Will County:

Location: 17-33N-14E Township: Washington

Acres: 75.88 Date: 11/29/2022







Soils data provided by USDA and NRCS.

Area Syn	nbol: IL197, Soil Area Version: 17		7	47	100		8
Code	Soil Description	Acres	Percent of field	II. State Productivity Index Legend	Corn Bu/A	Soybeans Bu/A	Crop productivity index for optimum management
**298B	Beecher silt loam, 2 to 4 percent slopes	45.19	59.6%		**150	**50	**113
232A	Ashkum silty clay loam, 0 to 2 percent slopes	15.42	20.3%		170	56	127
**530C2	Ozaukee silt loam, 4 to 6 percent slopes, eroded	9.98	13.2%		**143	**45	**104
153A	Pella silty clay loam, 0 to 2 percent slopes	4.99	6.6%		183	60	136
**298B2	Beecher silt loam, 2 to 4 percent slopes, eroded	0.30	0.4%		**144	**48	**108
Weighted Average					155.3	51.2	116.2

Table: Optimum Crop Productivity Ratings for Illinois Soil by K.R. Olson and J.M. Lang, Office of Research, ACES, University of Illinois at Champaign-Urbana. Version: 1/2/2012 Amended Table S2 B811

Crop yields and productivity indices for optimum management (B811) are maintained at the following NRES web site: http://soilproductivity.nres.illinois.edu/ ** Indexes adjusted for slope and erosion according to Bulletin 811 Table S3

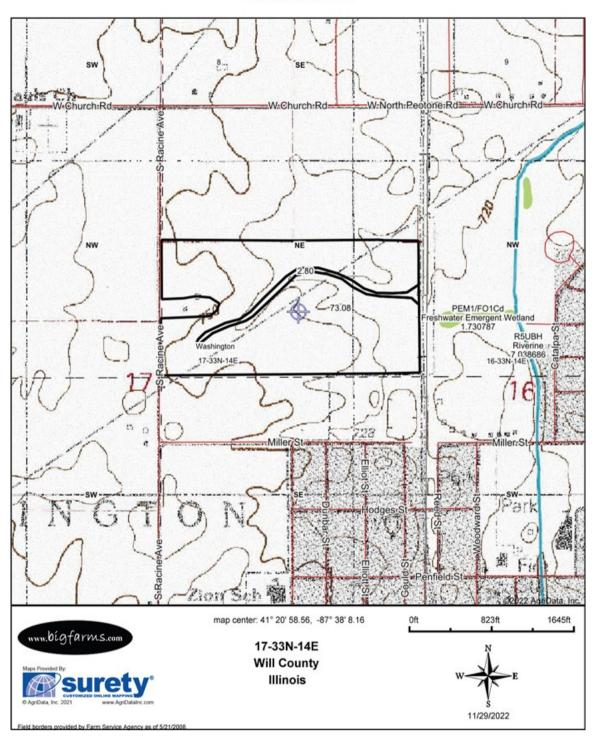
Soils data provided by USDA and NRCS. Soils data provided by University of Illinois at Champaign-Urbana.





78 AC BEECHER INDUSTRIAL TOPO MAP

Topography Map

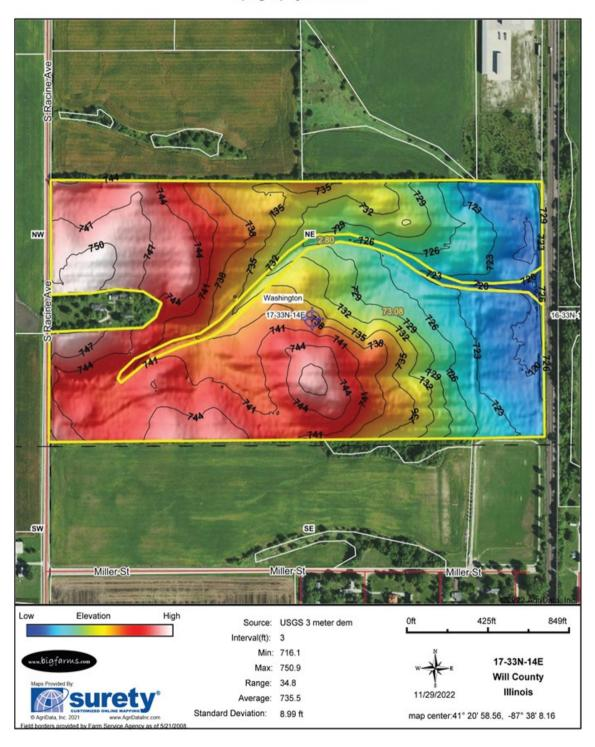






78 AC BEECHER INDUSTRIAL TOPO HILLSHADE MAP

Topography Hillshade

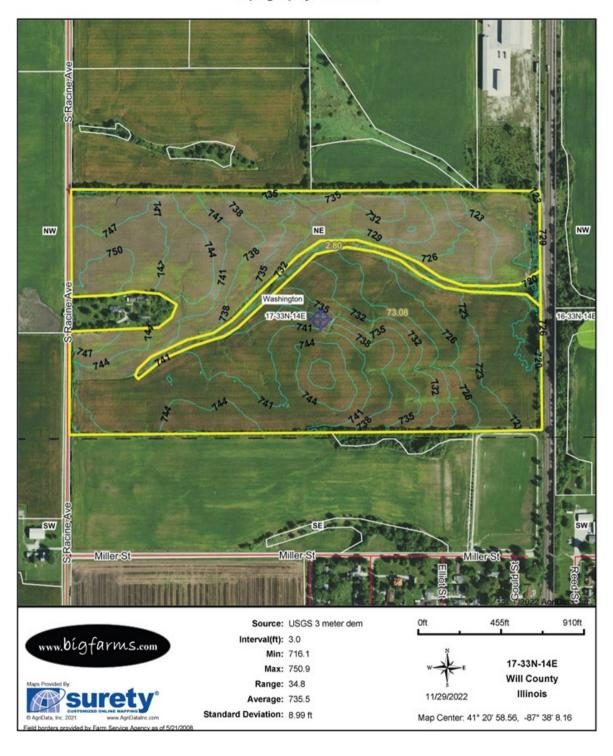






78 AC BEECHER INDUSTRIAL TOPO CONTOURS MAP

Topography Contours







78 AC BEECHER INDUSTRIAL WETLANDS MAP

Wetlands Map

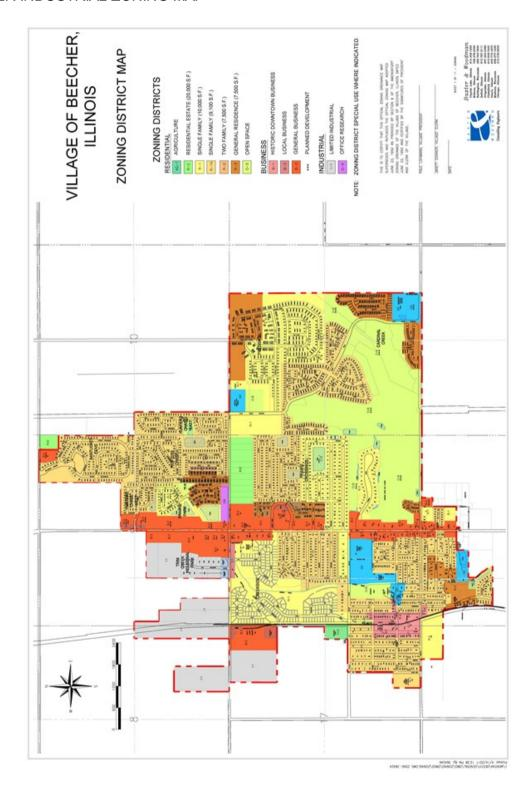


Data Source: National Wetlands Inventory website. U.S. Dol, Fish and Wildlife Service, Washington, D.C. http://www.fws.gov/wetlands/





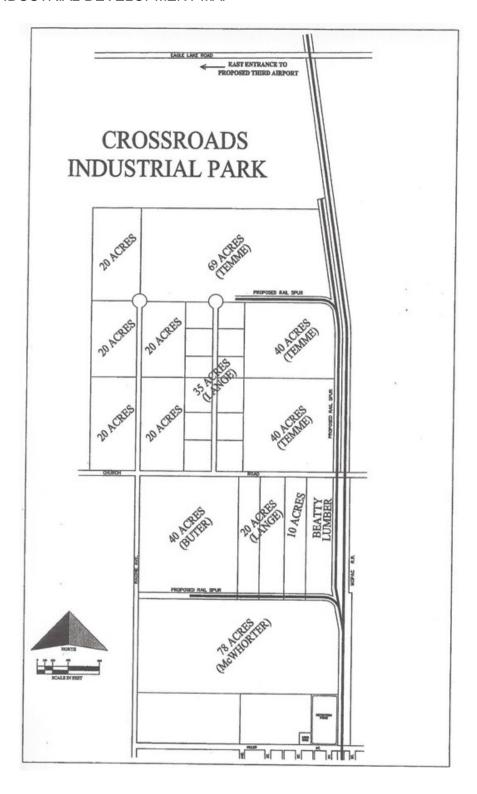
78 AC BEECHER INDUSTRIAL ZONING MAP







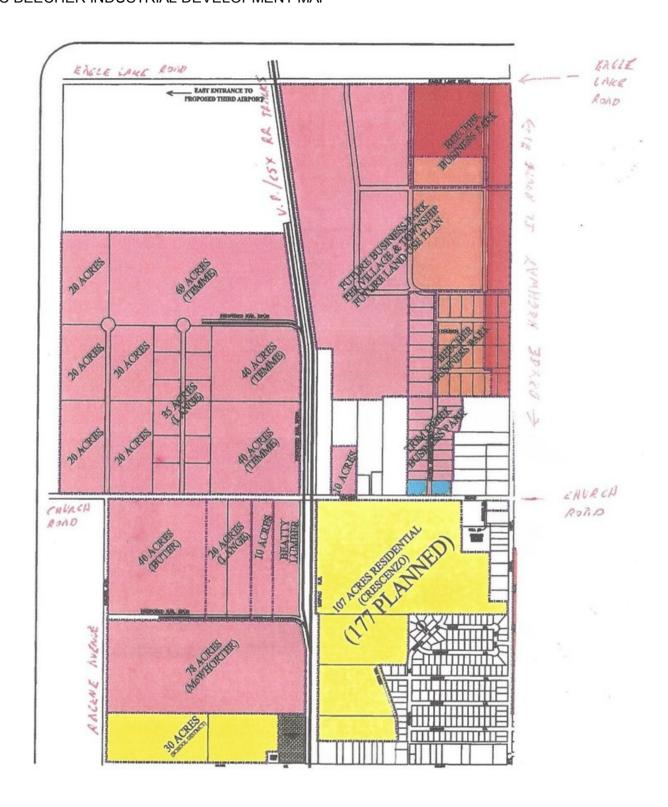
78 AC BEECHER INDUSTRIAL DEVELOPMENT MAP







78 AC BEECHER INDUSTRIAL DEVELOPMENT MAP







DOUGLAS W. DEININGER, ALC PROFESSIONAL BIOGRAPHY

As a member of the Illinois Farm and Land Brokers Chapter of the Realtors Land Institute, he was elected state President in 2000. In 2008 he acquired his Accredited Land Consultant accreditation (ALC) and also the Chapter awarded Mr. Deininger the Land Broker of the year award.

Doug has been a speaker at numerous Farmland Seminars sharing his expertise on farm land values, leasing, and 1031 like kind exchanges.

He has been a licensed farm real estate broker in Illinois for over 30 years. Throughout his career Mr. Deininger has sold or acquired approximately 100 million dollars in farm real estate. He has a genuine interest in finding the best possible solution for his clients.



AGENCY DISCLOSURE

Goodwin & Associates Real Estate, LLC has previously entered into an agreement with a client to provide certain real estate Illinois brokerage services through a Broker Associate who acts as that client's designated agent. As a result, **Broker Associate will not be acting as your agent but as agent of the seller**.

DISCLAIMER

These materials were prepared by Goodwin & Associates Real Estate, LLC, and contain selected information pertaining to the Property, and do not purport to be all-inclusive or to contain all of the information which prospective investors or users may desire. Additional information and an opportunity to inspect the Property will be made available upon request. Neither the Owner nor Goodwin & Associates Real Estate, LLC, nor any of their respective directors, officers, employees, shareholders or affiliates have made any representation or warranty, express or implied, as to the accuracy or completeness of this Presentation of any of its contents, and no legal commitment or obligation shall arise by reason of the Presentation or its contents. While we obtained the information above from sources we believe to be reliable, we have not verified the occupancy and make no guaranty, warranty or representation about it. It is submitted subject to the possibility of errors, corrections, change of price, or withdrawal without notice. If we have included projections, opinions, assumptions, or estimates they are for the purpose of example only, and may not represent current or future performance of the property. You, your tax, and legal advisers should conduct your own investigations of the property and the transaction.

