## 111± Acres in Rankin County, MS \$443,445



# **SURVISIONAL I UNITALIA HUNTING PROPERTIES** & REAL ESTATE<sup>56</sup>

Office 769.888.2522

### **Property Profile** The Rankin 111

#### Location:

- Pearl, MS
- Rankin County

NEW MAD

• Minutes from the Metro Area

#### **Coordinates:**

• 32.216, -90.0963

#### **Property Information:**

- 111± Acres
- Heavily Timbered
- Three Wildlife Plots in Place with Room for More
- Small Pond
- Access Via Private Gravel Road (Shared with 4 Landowners)
- Power and Water Available
- Deer and Turkey Hunting Opportunities
- Light Restrictions in Place

#### **Property Use:**

- Recreational
- Timberland
- Hunting
- Investment

#### Tax Information: Will Be Calculated at Closing After Final Acreage Determined by Survey

- Parcel 1#: F06-000039-00000
- Parcel 2#: F06-000040-00000 (Part of)



MICHAEL OSWALT PRINCIPAL BROKER C: 662-719-3967 O: 769-888-2522 michael@smalltownproperties.com 4848 Main St. - Flora, MS 39071

**SMALLTUW** 

HUNTING PROPERTIES & REAL ESTATE<sup>SM</sup>

smalltownproperties.com

f/15,000+ Followers

SHALLTE

Welcome to The Rankin 111! If you have been looking for a recreational timberland tract or mini-farm close to town, this 111± acre tract just might check your boxes. The location doesn't get much better from a drive time perspective. Located just off Berry Drive, you can be in your stand or on the tractor in just a few minutes from the metro area. This tract offers great timberland diversity that can hold and grow the whitetails. The makeup includes 80± acres of approximately 16-year-old planted pines and 31± acres of approximately 8-year-old natural regrowth cutover. This combination can be incredible from a wildlife standpoint. You will also find three wildlife plots in place with room for more if desired. There is a small pond on the property that could be stocked or just kept for a wildlife watering hole. The deer numbers have the potential to be great in this area, and you may even see/hear a turkey every now and then. Power is not too far from the southern property line and water runs along Berry Drive. Of course, there is always the option of a well for self-sufficiency. The access is via a private gravel road where the road maintenance will be split between four landowners who will all enjoy use of the road. Light restrictions in place and final acreage determined by survey. If you are in the market for a conveniently located tract in Rankin County, MS, give Michael Oswalt a call for your private tour of The Rankin 111 today! Additional acreage is available.



MICHAEL OSWALT PRINCIPAL BROKER C: 662-719-3967 O: 769-888-2522 michael@smalltownproperties.com 4848 Main St. - Flora, MS 39071 smalltownproperties.com

**F**/15,000+ Followers

STAR SMALLTON















MICHAEL OSWALT PRINCIPAL BROKER C: 662-719-3967 O: 769-888-2522 michael@smalltownproperties.com 4848 Main St. - Flora, MS 39071

F/15,000+ Followers


smalltownproperties.com



f/15,000+ Followers

4848 Main St. - Flora, MS 39071 smalltownproperties.com


Information is believed to be accurate but not guar





MICHAEL OSWALT PRINCIPAL BROKER C: 662-719-3967 O: 769-888-2522 michael@smalltownproperties.com 4848 Main St. - Flora, MS 39071 smalltownproperties.com

f/15,000+ Followers





MICHAEL OSWALT PRINCIPAL BROKER C: 662-719-3967 O: 769-888-2522 michael@smalltownproperties.com 4848 Main St. - Flora, MS 39071 smalltownproperties.com

f/15,000+ Followers



320 FT

(3)

## **Aerial Map**

### TOPO MAP SMALLTOWN HUNTING PROPERTIES & REAL ESTATE<sup>M</sup> MICHAEL OSWALT

050/5

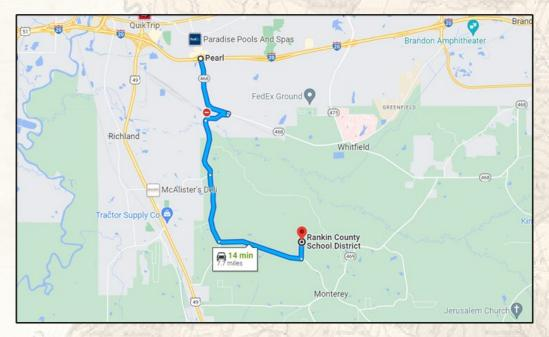
PRINCIPAL BROKER C: 662-719-3967 O: 769-888-2522 michael@smalltownproperties.com 4848 Main St. - Flora, MS 39071

f/15,000+ Followers

smalltownproperties.com

			0	57				0.00
	SOIL CODE	SOIL DESCRIPTION	ACRES	%	CPI	NCCPI	CAP	
	35C2	Tippah silt loam, 5 to 8 percent slopes, moderately eroded	35.06	30.91	0	70	3e	A second second
HAVE	64F	Smithdale-Providence association, 8 to 35 percent slopes	32.38	28.55	0	51	7e	
LONDON DR	65D	Smithdale-Providence complex, 8 to 17 percent slopes	16.66	14.69	0	67	6e	
No.	35B2	Tippah silt loam, 2 to 5 percent slopes, eroded	11.81	10.41	0	75	2e	A CARACTER STATES
5		nppan sit loan, 2 to 5 percent slopes, eroded						
2	55B	Kipling silt loam, 2 to 5 percent slopes, eroued	9.44	8.32	0	67	3e	
8	55B 49B2			8.32 3.12	0	67 41	3e 2e	3562
		Kipling silt loam, 2 to 5 percent slopes	9.44	_				3562 NAVES PL
2	49B2	Kipling silt loam, 2 to 5 percent slopes Savannah loam, 2 to 5 percent slopes, eroded	9.44 3.54	3.12	0	41	2e	

# Soil Map



#### Google Map Directions



MICHAEL OSWALT PRINCIPAL BROKER C: 662-719-3967 O: 769-888-2522 michael@smalltownproperties.com 4848 Main St. - Flora, MS 39071 smalltownproperties.com