#### Turnkey Hunting Tract 51± Acres in Simpson County, MS



#### \$135,000



Are you searching for a turnkey hunting tract in Simpson County, MS? This 51+/- acre parcel features an internal trail system and an easily navigable timber stand. Located between the Strong River and the Pearl River in SW Simpson County, MS, this picturesque wooded area is home to whitetails and some feral hogs thriving in the rich river bottom soil. A small creek meanders through the property, which is a desirable feature. Situated about 45 minutes from Brookhaven or Brandon, MS, with access via a deeded easement from Lee Bass Road, this property is ready to make your own. The food plot is prepped for planting, and the shooting house is in place – claim this tract for yourself! Call David to schedule a private showing!

Directions from the intersection of Highway 27 and Highway 28 at Georgetown, MS: Travel Highway 28 East for 5.3 miles. Turn right onto Lee Bass Road and travel 2.1 miles. The property entrance will be on your right. <u>Google Map Link</u>



Office: 601.898.2772 Cell: 601.415.3883 DBelden@TomSmithLand.com



A Real Estate Expert You Can Trust

TomSmithLandandHomes.com

Information is believed to be accurate but not guaranteed.






## A Real Estate Expert You Can Trust TomSmithLandandHomes.com









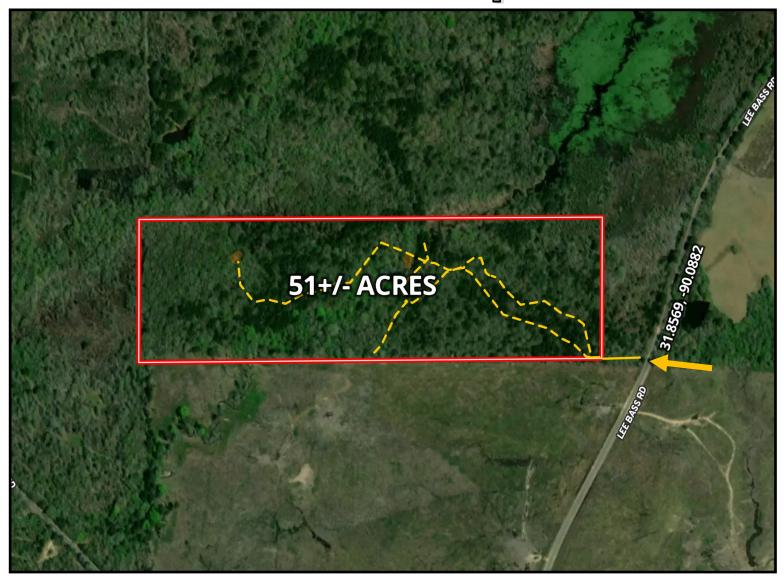
Cell: 601.415.3883 DBelden@TomSmithLand.com

### IOM HOMES Expect More. Get More.

## A Real Estate Expert You Can Trust TomSmithLandandHomes.com







#### CLICK HERE FOR AN INTERACTIVE MAP LINK

\*Yellow line indicates deeded easement to property



Office: 601.898.2772 Cell: 601.415.3883 DBelden@TomSmithLand.com

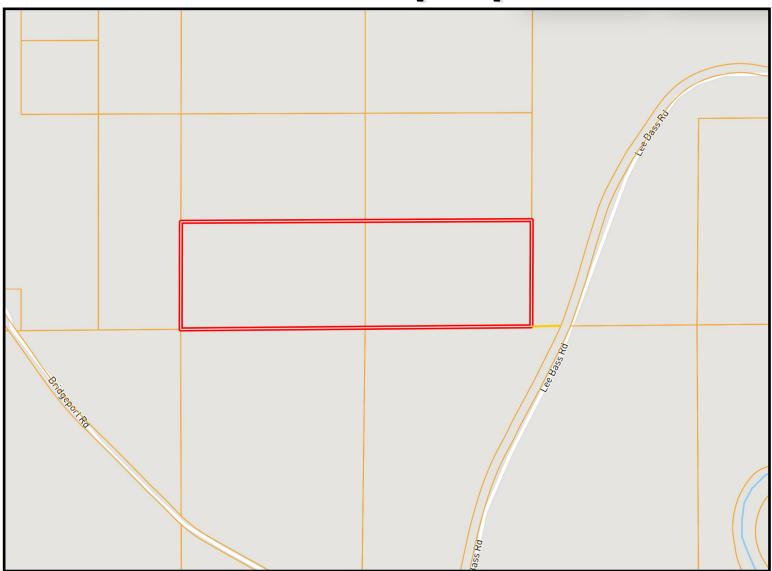




A Real Estate Expert You Can Trust

TomSmithLandandHomes.com







A Real Estate Expert You Can Trust

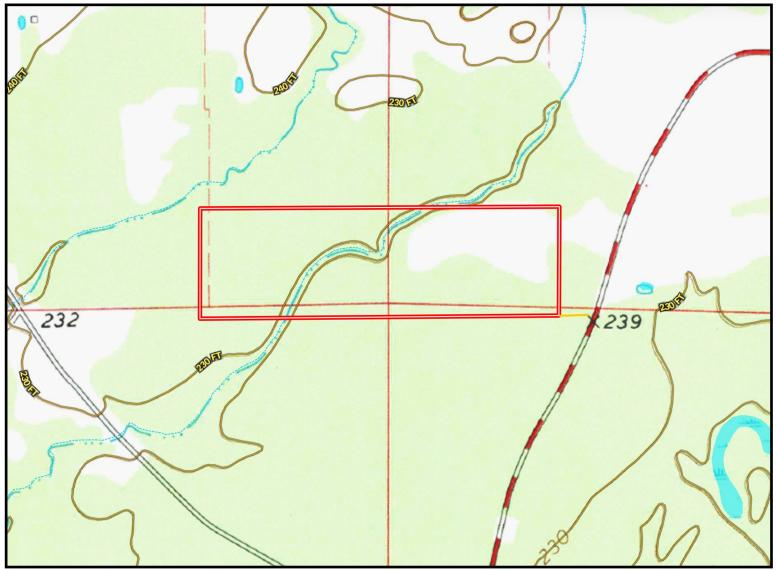
TomSmithLandandHomes.com





Information is believed to be accurate but not guaranteed.







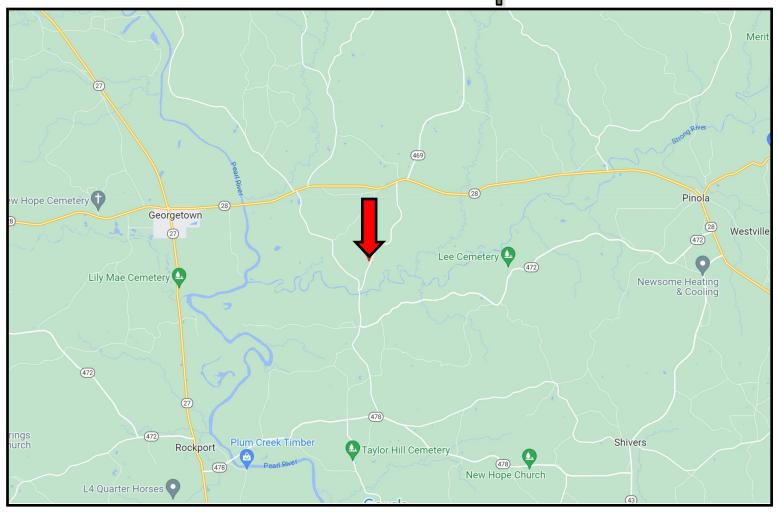
Cell: 601.415.3883 DBelden@TomSmithLand.com

### 10111 Expect More. Get More.

## A Real Estate Expert You Can Trust TomSmithLandandHomes.com



# **Directional Map**



Directions from the intersection of Highway 27 and Highway 28 at Georgetown, MS: Travel Highway 28 East for 5.3 miles. Turn right onto Lee Bass Road and travel 2.1 miles The property entrance will be on your right. <u>Google Map Link</u>

