

Property Profile

The Madison 4.93

Location:

- Canton, MS
- Madison County

NEW MAP

Lincoln Street

Coordinates:

• 32.6185, -90.0271

Property Information:

- 4.93± Acres
- Zoned I-2 (Heavy Industrial District)
- Frontage Along 4 Paved Roads
- Topography is Generally Flat
- Power and Water Available by the City of Canton
- Conveniently Located to I-55, Highway 16, and Highway 51

Property Use:

- Business Opportunity
- Investment

Tax Information: 2022-\$ 502.86

Parcel #: 093D-18D-012-00-00



f/15,000+ Followers



SMALLTOWN HUNTING PROPERTIES

HUNTING PROPERTIES & REAL ESTATESM

MICHAEL OSWALT

PRINCIPAL BROKER

C: 662-719-3967

O: 769-888-2522

michael@smalltownproperties.com

4848 Main St. - Flora, MS 39071

smalltownproperties.com

Information is believed to be accurate but not guarantee

Welcome to the Industrial 4.93 in the City Limits of Canton, Mississippi. This 4.93± surveyed acre parcel, located in Madison County, is zoned I-2 (Heavy Industrial District) and awaits your new business venture. The property is triangular and enjoys frontage along four paved roads — Miller Street to the east, Industrial Drive to the north, Lincoln Street to the west, and Yandell Avenue to the south. The topography is generally flat. A small portion of the southeast corner lies in the FEMA Flood Zone. This area is serviced by the City of Canton for electrical and water. The location is convenient being just 0.4± miles north of Highway 16, 0.5± miles east of Highway 51, and 2.60± miles east of Interstate 55. If you have been searching for an affordable Industrial tract in Canton, MS, call Michael Oswalt for your private showing of the Industrial 4.93 today!











HUNTING PROPERTIE & REAL ESTATESM

MICHAEL OSWALT

PRINCIPAL BROKER

C: 662-719-3967 O: 769-888-2522

michael@smalltownproperties.com

4848 Main St. - Flora, MS 39071

smalltownproperties.com

Information is believed to be accurate but not guarant

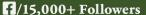














SHALLTOWN HUNTING PROPERTIES & REAL ESTATESM

MICHAEL OSWALT

PRINCIPAL BROKER

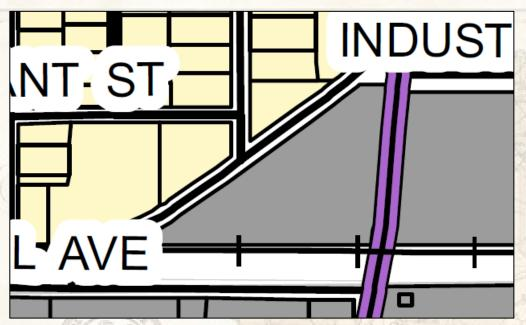
C: 662-719-3967

O: 769-888-2522

michael@smalltownproperties.com

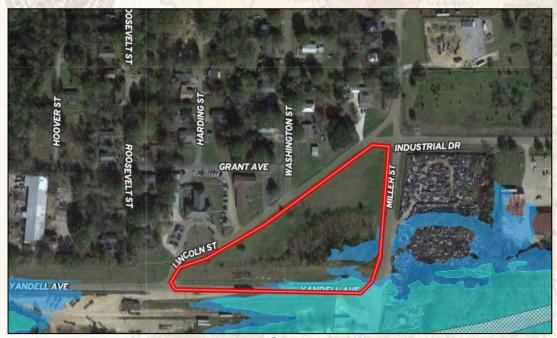
4848 Main St. - Flora, MS 39071

smalltownproperties.com



Zoning Map

I-2 Heavy Industrial District



FEMA Flood Map



HUNTING PROPERTIES & REAL ESTATE[™]

HAEL OSWALT

PRINCIPAL BROKER

C: 662-719-3967

O: 769-888-2522

michael@smalltownproperties.com

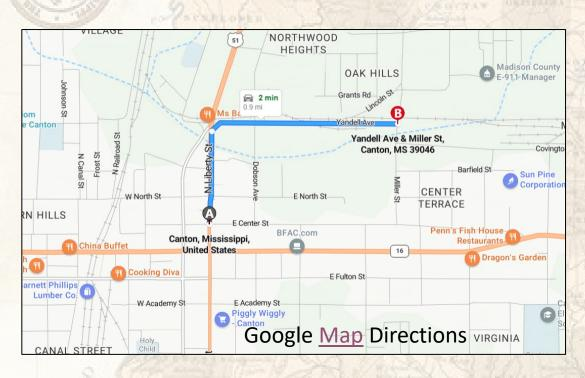
4848 Main St. - Flora, MS 39071

smalltownproperties.com



Aerial Map

Land id Link







SMALLTOWN

HUNTING PROPERTIES & REAL ESTATESM

MICHAEL OSWALT

PRINCIPAL BROKER

C: 662-719-3967

O: 769-888-2522

michael@smalltownproperties.com

4848 Main St. - Flora, MS 39071

smalltownproperties.com

Information is believed to be accurate but not guarantee