
Residential Homesite 2.1+/- Acres in Lowndes County, MS



Are you looking for a place to build your dream home in Lowndes County, MS? Here are 2.1+/- acres in the Columbus city limits. It is minutes from all major schools, businesses, and highways. This property could be split into smaller parcels and offers all utilities at the street! This property features mature pecan trees, making your yard one of a kind. Its easy access to Highway 45 or 82 makes it easy to get to neighboring towns such as Starkville. To schedule a private showing, call or text Walker!

Directions from Hwy 82 in Columbus, MS: Take the exit for 5th Street. Merge onto Hwy 50/Hwy 69 S. Turn left onto N 8th/9th Avenue and travel 299ft. Turn left onto 6th Street North. After .5 miles, the property will be on your right. <u>Google Map Link</u>



TomSmithLandandHomes.com

Information is believed to be accurate but not guaranteed





LändRepo

2011-2022

BEST



Call me today!

WALKER TRANUM, REALTOR * Walker@TomSmithHomes.com 662.268.6333 office | 662.769.1442 cell



TomSmithLandandHomes.com

Information is believed to be accurate but not guaranteed.

Aerial Map



Click Here for Interactive Link



WALKER TRANUM, REALTOR * Walker@TomSmithHomes.com 662.268.6333 office | 662.769.1442 cell



TomSmithLandandHomes.com

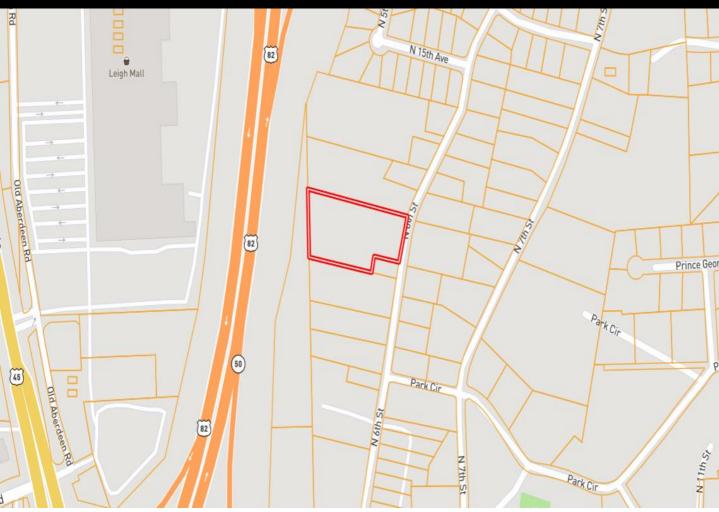
LändReno

2011-2022

BES

Information is believed to be accurate but not guaranteed

Ownership Map





WALKER TRANUM, REALTOR* Walker@TomSmithHomes.com 662.268.6333 office | 662.769.1442 cell



TomSmithLandandHomes.com

LändRepor

2011-2022

BEST

Information is believed to be accurate but not guaranteed.

Flood Map





WALKER TRANUM, REALTOR * Walker@TomSmithHomes.com 662.268.6333 office | 662.769.1442 cell



TomSmithLandandHomes.com

LändRepo

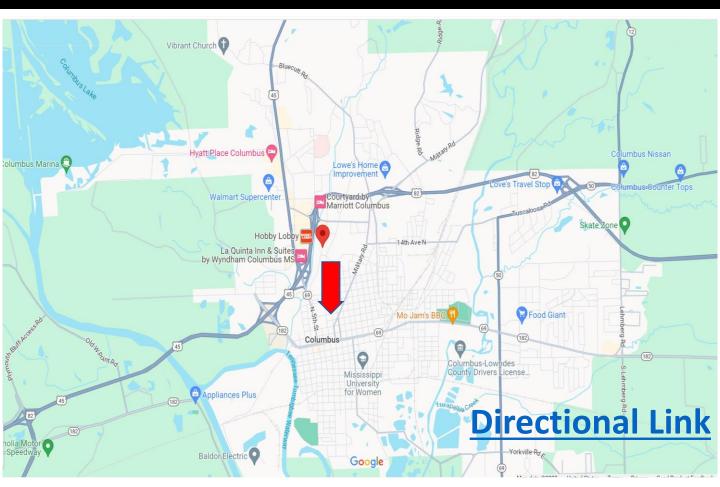
2011-2022

BES

BROKERAGE

Information is believed to be accurate but not guaranteed.

Directional Map



Directions from Hwy 82 in Columbus, MS: Take the exit for 5th Street. Merge onto Hwy 50/Hwy 69 S. Turn left onto N 8th/9th Avenue and travel 299ft. Turn left onto 6th Street North. After .5 miles, the property will be on your right.



Information is believed to be accurate but not guaranteed