

200 CLIFF RD. WOODSBORO, TX 78377 REFUGIO COUNTY

20± ACRES | \$240,000



200 CLIFF RD. WOODSBORO, TX 78377 REFUGIO COUNTY

PROPERTY DESCRIPTION.

Nestled in the heart of the Texas Coastal Bend in Refugio County lies this 20-acre with tons of potential. This splendid tract is not only a source of income from its Coastal Bermuda hay meadow, which yields 3 cuttings a year, but also a great hunting property. Bound by perimeter fencing on three sides & 1500 ft of Cliff Rd frontage, this property is currently under Ag Exemption. Adding to its allure is a 2500 sqft Quonset style metal building with a spacious 2000 sqft unfinished barndo apartment awaiting your finishing touches. Additional amenities on this property include a 2-inch capped shallow water well casing, 6kw generator, & a 250 g propane tank.

Whether you're looking for hay production or a versatile space for your agricultural or recreational needs - this property offers a rare combination of productivity and potential. Do not miss this out!!







All information is deemed reliable, but is not warranted by MOCK RANCHES GROUP. All information is subject to change without prior notice.



MOCK RANCHES | FOR SALE

200 CLIFF RD. WOODSBORO, TX 78377 REFUGIO COUNTY




All information is deemed reliable, but is not warranted by MOCK RANCHES GROUP. All information is subject to change without prior notice.



MOCK RANCHES | FOR SALE

200 CLIFF RD. WOODSBORO, TX 78377 REFUGIO COUNTY





All information is deemed reliable, but is not warranted by MOCK RANCHES GROUP. All information is subject to change without prior notice.



200 CLIFF RD. WOODSBORO, TX 78377 REFUGIO COUNTY



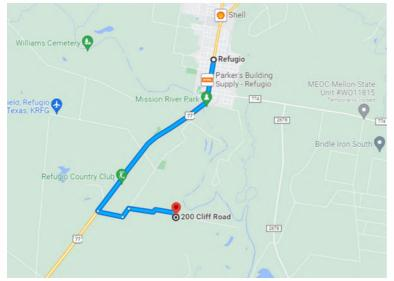
DRIVING DIRECTIONS.

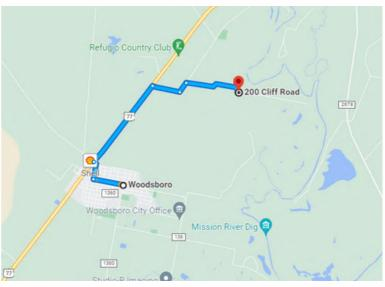
From Refugio, TX:

drive for 1.3 miles. The property is on the right.

From Woodsboro, TX

Head south on Hwy 77 for 3.3 miles. Then, make a left onto Toups Travel north on Hwy 77 for 1.7 miles. Then, make a right onto Toups Rd and continue for half a mile. Next, take a left onto Suntide Rd Rd and continue for half a mile. Next, take a left onto Suntide Rd and travel for a quarter mile. Finally, make a right onto Cliff Rd and and drive for a quarter mile. Finally, make a right onto Cliff Rd and proceed for 1.3 miles. The property is on the right.





All information is deemed reliable, but is not warranted by MOCK RANCHES GROUP. All information is subject to change without prior notice.



CHAD ANDRUS, ALC Accredited Land Specialist

chadandrus@mockranches.com 832-402-9211 ww.mockranches.com



kw





All materials and information received or derived from Mock Ranches its directors, officers, agents, advisors, affiliates and/or any third party sources are provided without representation or warranty as to completeness, veracity, or accuracy, condition of the property, compliance or lack of compliance with applicable governmental requirements, developability or suitability, financial performance of the property, projected financial performance of the property for any party's intended use or any and all other matters. Neither Mock Ranches, its directors, officers, agents, advisors, or affiliates makes any representation or warranty, express or implied, as to accuracy or completeness of the materials or information provided, derived, or received. Materials and information from any source, whether written or verbal, that may be furnished for review are not a substitute for a party's active conduct of its own due diligence to determine these and other matters of significance to such party. Mock Ranches will not investigate or verify any such matters or conduct due diligence for a party unless otherwise agreed in writing. EACH PARTY SHALL CONDUCT ITS OWN INDEPENDENT INVESTIGATION AND DUE DILIGENCE.



Disclaimer: Although the Broker or Agent has used reasonable care in obtaining data, this material is submitted without representation, warranty, or guarantees, and is subject to errors and omissions Moreover, all information is subject to changes by the owner as to price or terms, to prior lease, to withdrawal of the property from the market, and to other events beyond the control of the Broker.

