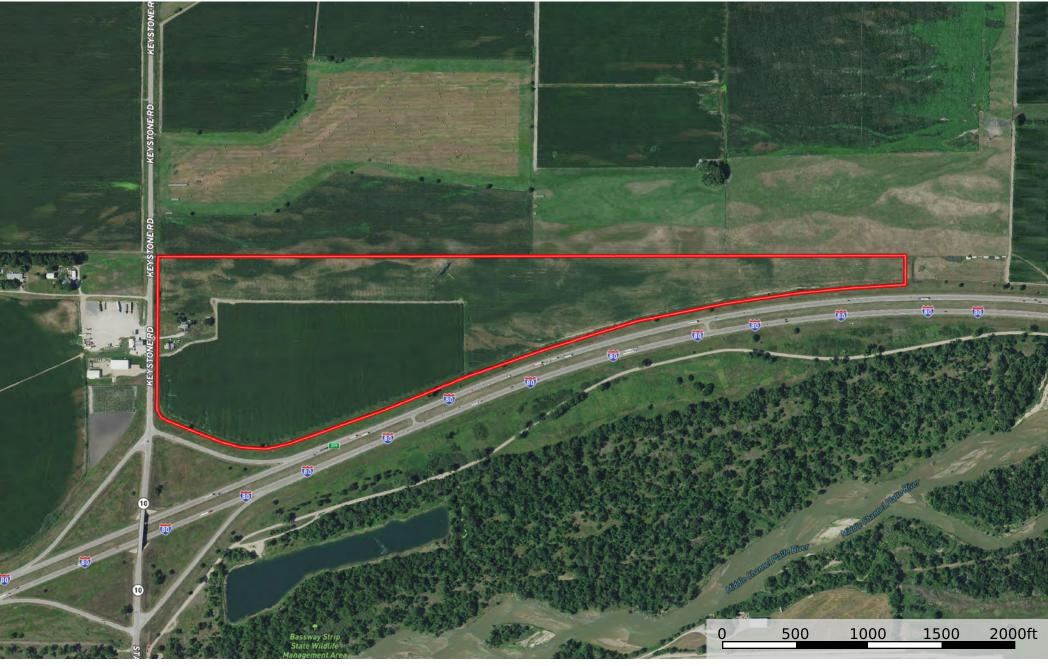
### Buffalo07

Buffalo County, Nebraska, AC +/-



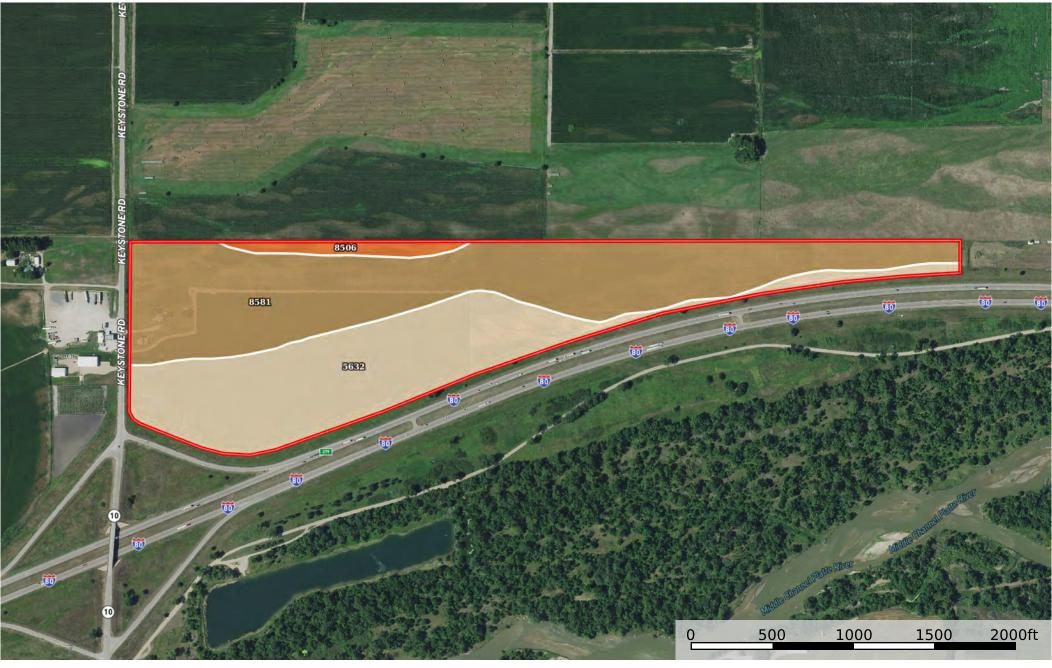




## Buffalo07

Buffalo County, Nebraska, AC +/-







# | Boundary 84.25 ac

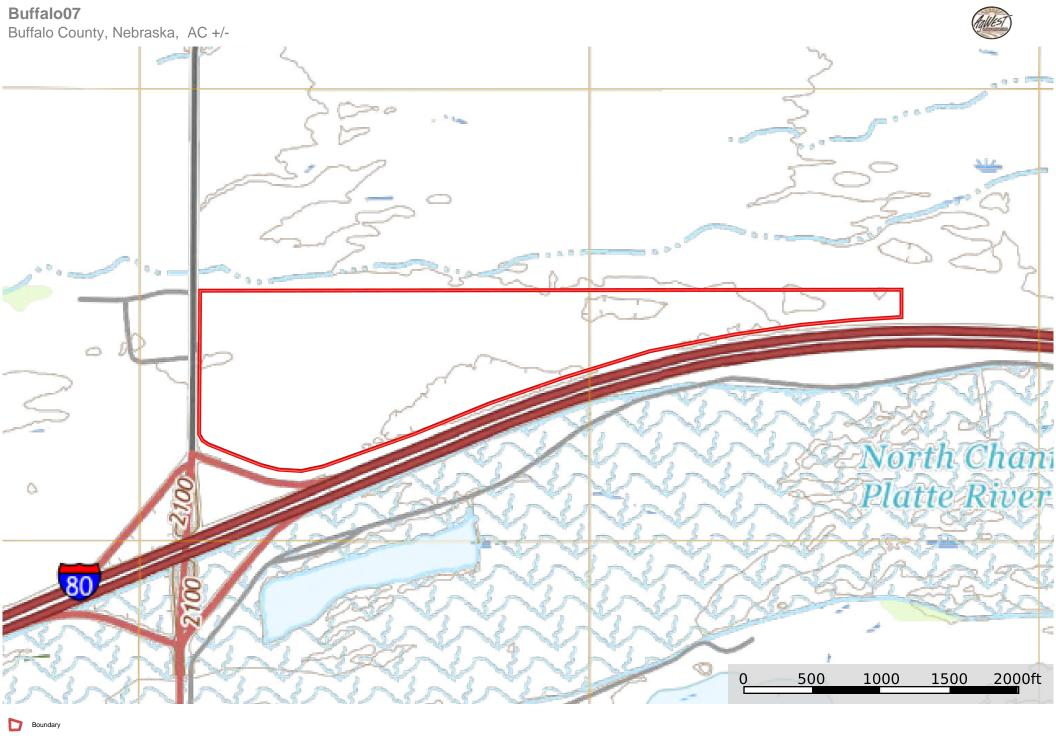
SOIL CODE	SOIL DESCRIPTION	ACRES	%	CPI	NCCPI	CAP
8581	Wann fine sandy loam, rarely flooded	46.9	55.66	0	41	2w
5632	Platte soils, occasionally flooded	34.69	41.17	0	22	6w
8506	Lex silt loam, rarely flooded	2.66	3.16	0	28	3w
TOTALS		84.25( *)	100%	-	32.76	3.68

<sup>(\*)</sup> Total acres may differ in the second decimal compared to the sum of each acreage soil. This is due to a round error because we only show the acres of each soil with two decimal.



#### **Grazing Cultivation**

- (c) climatic limitations (e) susceptibility to erosion
- (s) soil limitations within the rooting zone (w) excess of water



#### Buffalo07

Buffalo County, Nebraska, AC +/-



