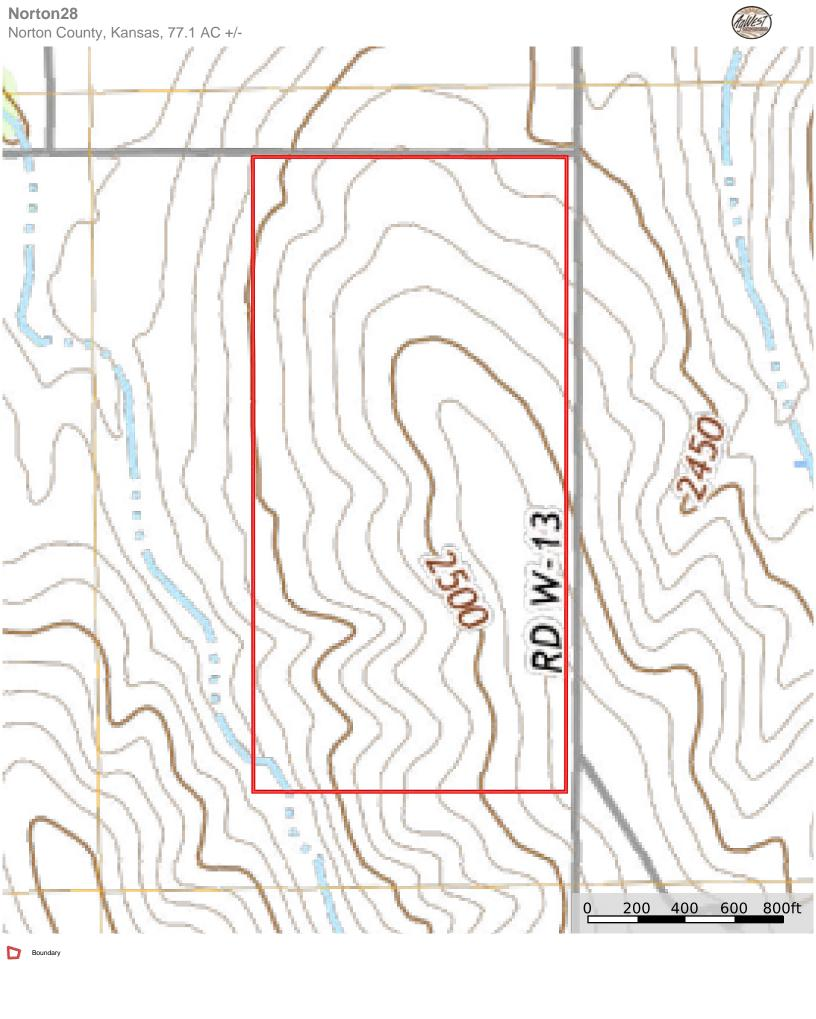
## Norton28 Norton County, Kansas, 77.1 AC +/-





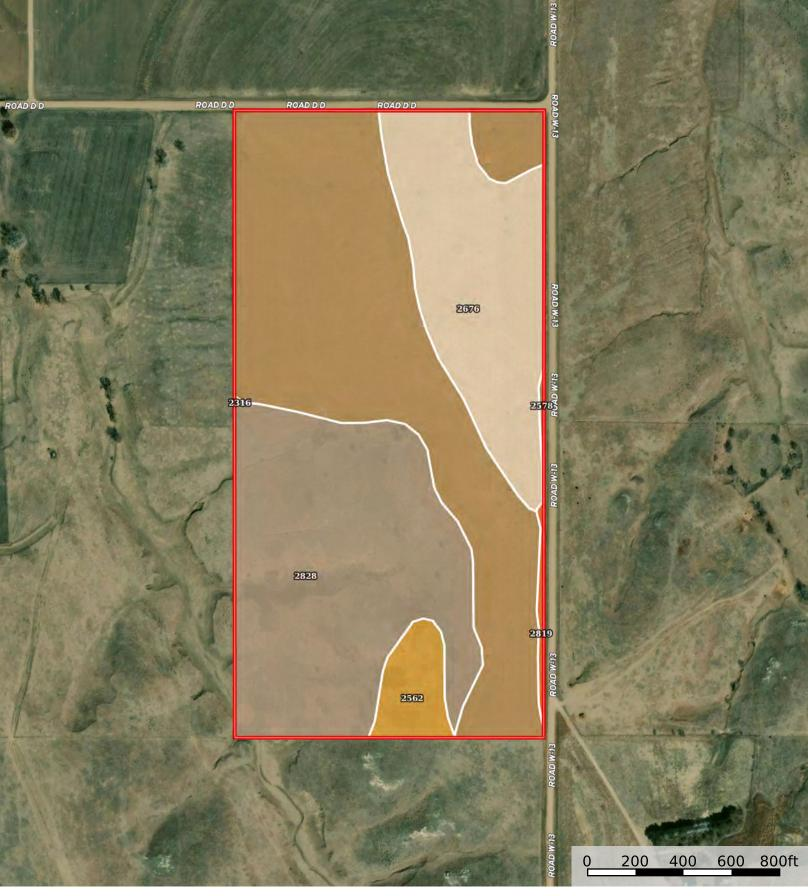


Boundary



## Norton County, Kansas, 77.1 AC +/-







Boundary

## | Boundary 77.03 ac

SOIL CODE	SOIL DESCRIPTION	ACRES	%	СРІ	NCCPI	CAP
2578	Coly and Uly silt loams, 6 to 10 percent slopes, eroded	32.51	42.2	0	65	4e
2828	Uly-Penden complex, 6 to 20 percent slopes	25.75	33.43	0	65	6e
2676	Holdrege silt loam, 3 to 7 percent slopes, eroded, plains and breaks	15.46	20.07	0	70	3e
2562	Campus-Canlon complex, 3 to 30 percent slopes	2.78	3.61	0	31	6e
2819	Uly silt loam, 6 to 11 percent slopes	0.51	0.66	0	76	4e
2316	Cozad silt loam, 2 to 5 percent slopes, rarely flooded	0.02	0.03	0	57	3e
TOTALS		77.03( *)	100%	1	64.85	4.54

(\*) Total acres may differ in the second decimal compared to the sum of each acreage soil. This is due to a round error because we only show the acres of each soil with two decimal.



2000

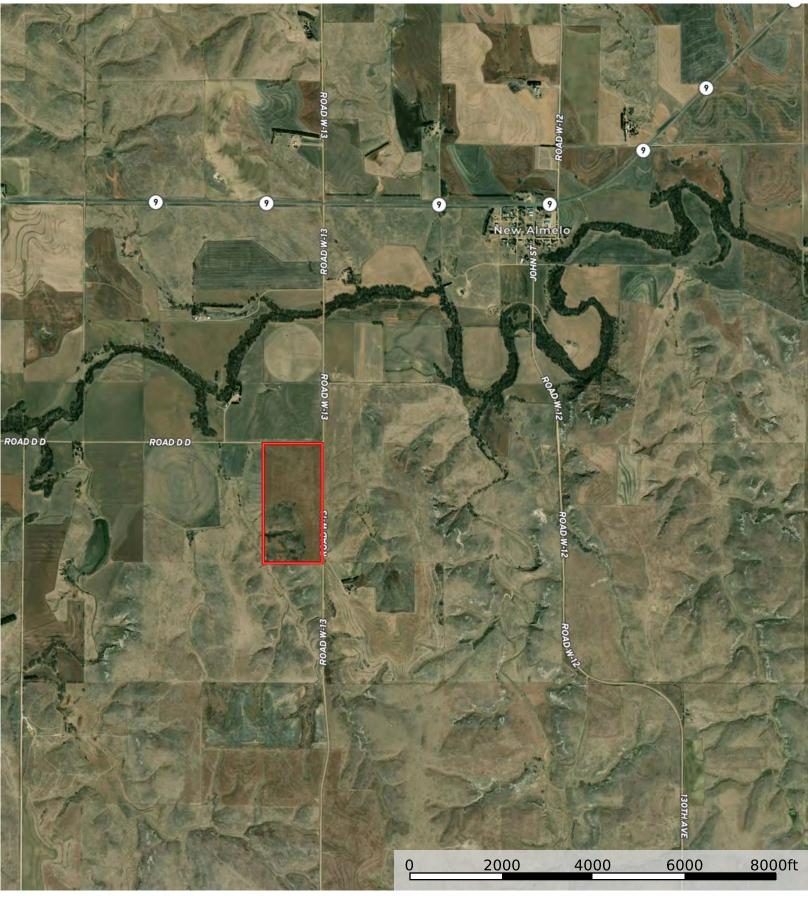
4000



6000

8000ft







Boundary