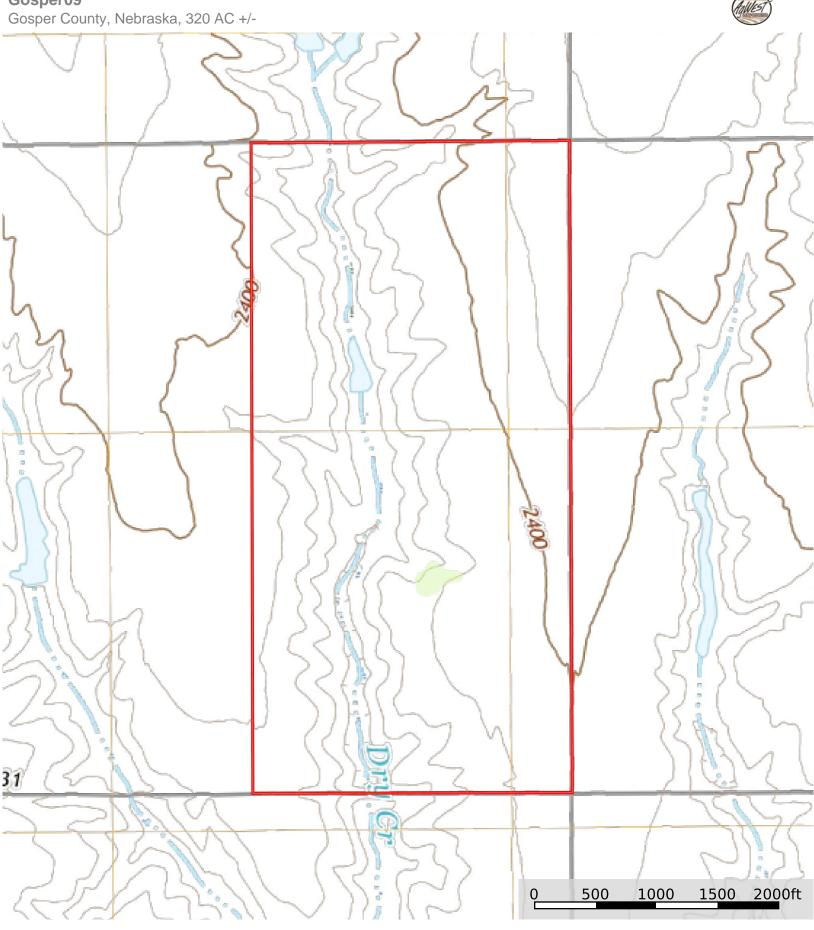


D Boundary

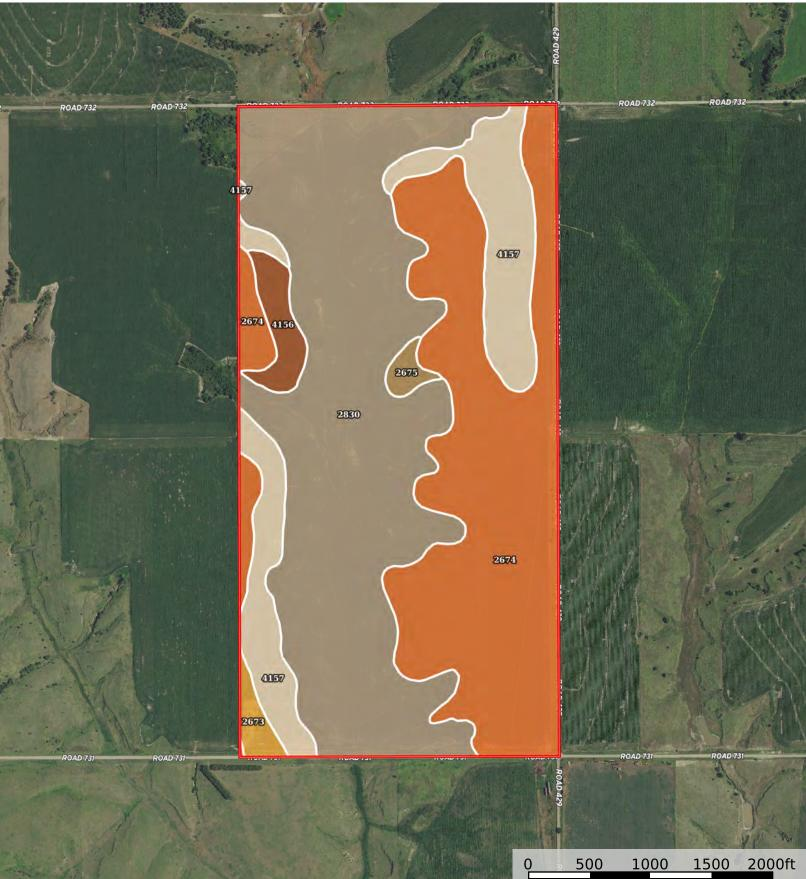






Gosper County, Nebraska, 320 AC +/-





D Boundary



|D Boundary 321.78 ac

SOIL CODE	SOIL DESCRIPTION	ACRES	%	CPI	NCCPI	CAP
2830	Uly-Coly silt loams, 11 to 30 percent slopes	149.3 3	46.41	0	64	6e
2674	Holdrege silt loam, 1 to 3 percent slopes, plains and breaks	116.6 2	36.24	0	78	2e
4157	Holdrege-Uly silt loams, 3 to 7 percent slopes, eroded	42.53	13.22	0	67	3e
4156	Holdrege-Uly silt loams, 1 to 3 percent slopes	7.15	2.22	0	77	2e
2673	Holdrege silt loam, 0 to 1 percent slopes, plains and breaks	3.66	1.14	0	79	2c
2675	Holdrege silt loam, 3 to 7 percent slopes, plains and breaks	2.49	0.77	0	77	3e
TOTALS		321.7 8(*)	100%	-	70.03	4.0

(*) Total acres may differ in the second decimal compared to the sum of each acreage soil. This is due to a round error because we only show the acres of each soil with two decimal.

Capability Legend

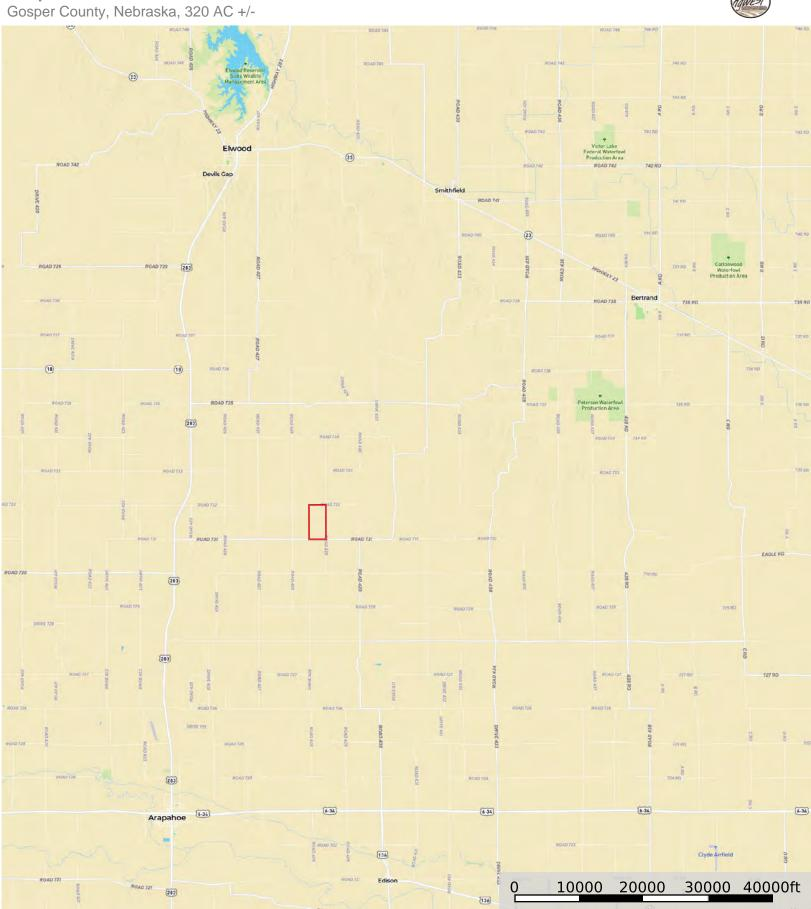
Increased Limitations and Hazards

Decreased Adaptability and Freedom of Choice Users

Land, Capability									
	1	2	3	4	5	6	7	8	
'Wild Life'									
Forestry									
Limited					+				
Moderate									
Intense			+						
Limited									
Moderate									
Intense									
Very Intense									

Grazing Cultivation

- (c) climatic limitations (e) susceptibility to erosion
- (s) soil limitations within the rooting zone (w) excess of water

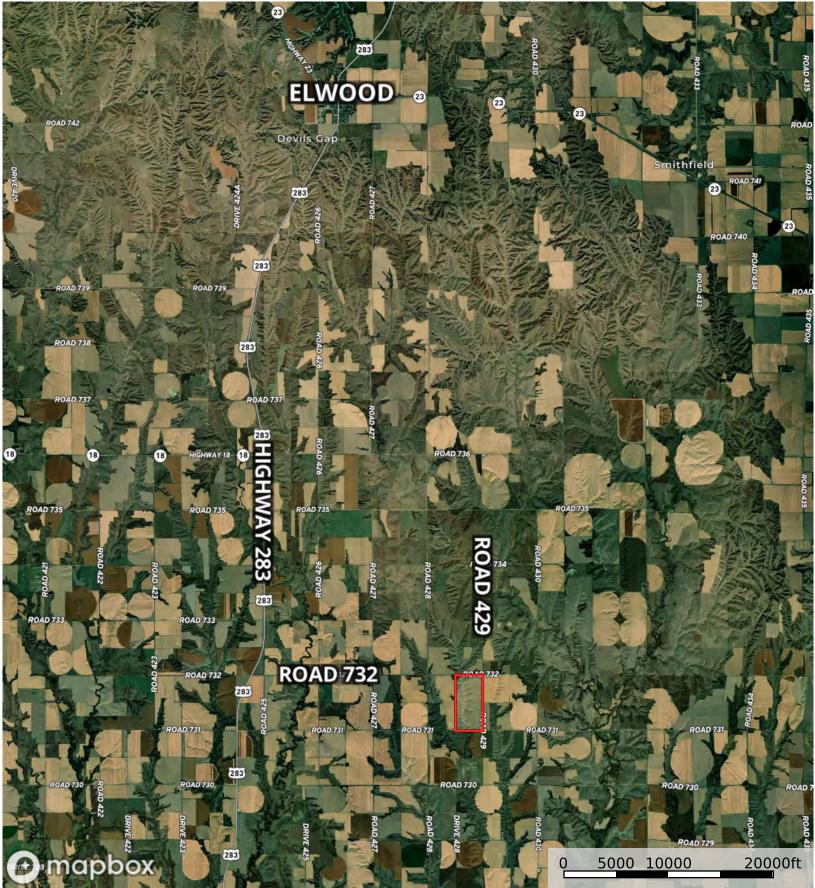


D Boundary



Gosper County, Nebraska, 320 AC +/-





D Boundary



The information contained herein was obtained from sources deemed to be reliable. Land idTM Services makes no warranties or guarantees as to the completeness or accuracy thereof.