Country Retreat

180± ACRES WITH A HOME IN SCOTT COUNTY, MS







- 3,500 SF Home with a 2,000 SF Wrap-Around Porch
- Panoramic Views of a 5± Acre Pond Stocked with Bass and Bream
- 30x40 Pole Barn with Three Sides Enclosed for Equipment Storage
- 180± Acres with an Established Road System
- Multiple Sites for Food Plots
- Abundant Wildlife Signs and Frequent Deer Spotting
- Clear-Cut Five Years Ago, Now Featuring
 5-Year Regeneration Pines

11281 Highway 21 Forest, MS, 39074 GOOGLE MAP LINK



COLBY

Office COLOGO

Office: 601.898.2772 Cell: 601.668.8096 Colby@TomSmithLand.com



A Real Estate Expert You Can Trust

TomSmithLandandHomes.com

2011-2023 BEST BECKERAGES

180± ACRES WITH A HOME IN SCOTT COUNTY, MS



Welcome to your new country retreat in Scott County, MS. Upon leaving Highway 21, a 3/10-mile driveway leads to the stunning house overlooking the pond. The 3,500-square-foot home with a spacious 2,000-square-foot wrap-around porch offers panoramic views of the picturesque 5-acre stocked pond filled with bass and bream, ideal for sunset admiration. The screened back porch is perfect for sunrise views and has a beautiful wood-burning fireplace. The house has a standing-seam metal roof, and approximately 80-85% of the house was crafted from wood harvested from the property. With four bedrooms and three full baths, the house includes a living room with a striking 25-foot vaulted ceiling and a stone fireplace reaching the ceiling, equipped with gas logs. Upstairs, a balcony with a sitting area provides a serene spot to gaze over the pond. The kitchen is a chef's dream, featuring custom-built cabinets, granite countertops, and a gas stove. A 500-gallon in-ground propane tank powers the on-demand water heater, stove, and gas logs. Climate control is ensured by two four-ton AC/heating units for the bottom floor and two two-ton units for the top floor.

Additionally, there's a convenient 2-car open-style carport with a storage shed and a bathroom with a sink. The property also has a spacious 30x40 pole barn, walled on three sides, providing ample storage for equipment. This unique property spans approximately 180± acres, featuring an established road system and multiple sites for food plots. Abundant wildlife signs and frequent deer sightings make it a nature lover's paradise. The property, being clear-cut five years ago, now has 5-year regeneration pines growing. This extraordinary house is truly a one-of-a-kind gem. Call Colby to schedule a viewing and experience the beauty of this property firsthand!

COLBY WATSON

REALTOR®

Office: 601.898.2772 Cell: 601.688.8096 Colby@TomSmithLand.com



A Real Estate Expert You Can Trust















Office: 601.898.2772 Cell: 601.688.8096 Colby@TomSmithLand.com





















Office: 601.898.2772 Cell: 601.688.8096 Colby@TomSmithLand.com

















Expect More. Get More.

COLBY WATSON REALTOR®

Office: 601.898.2772 Cell: 601.688.8096 Colby@TomSmithLand.com



















Office: 601.898.2772 Cell: 601.688.8096 Colby@TomSmithLand.com

















Office: 601.898.2772 Cell: 601.688.8096 Colby@TomSmithLand.com





















Office: 601.898.2772 Cell: 601.688.8096 Colby@TomSmithLand.com

















Office: 601.898.2772 Cell: 601.688.8096 Colby@TomSmithLand.com





















Office: 601.898.2772 Cell: 601.688.8096 Colby@TomSmithLand.com

















Office: 601.898.2772 Cell: 601.688.8096 Colby@TomSmithLand.com



















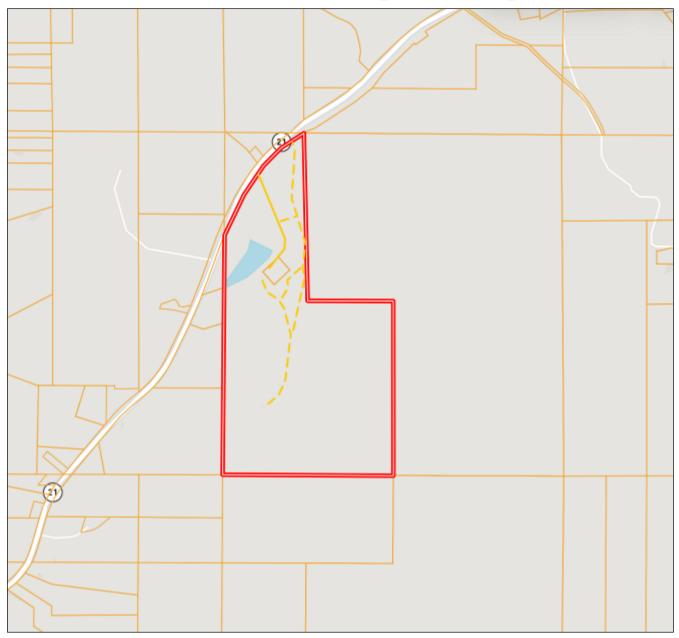


Office: 601.898.2772 Cell: 601.688.8096 Colby@TomSmithLand.com





Ownership Map



COLBY WATSON REALTOR®

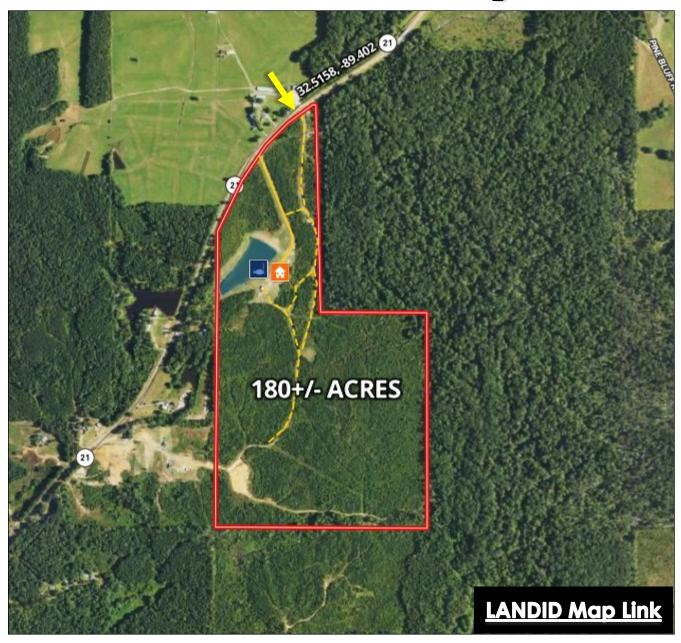
Office: 601.898.2772 Cell: 601.688.8096 Colby@TomSmithLand.com



A Real Estate Expert You Can Trust



Aerial Map



COLBY WATSON REALTOR®

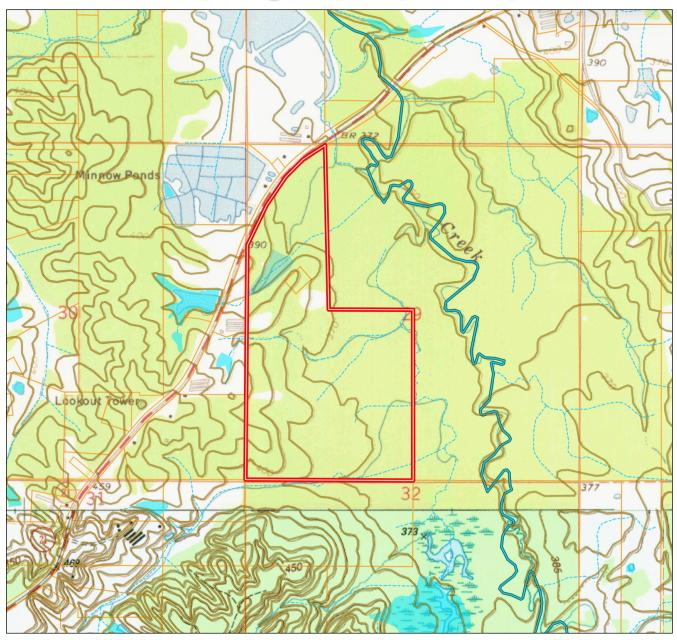
Office: 601.898.2772 Cell: 601.688.8096 Colby@TomSmithLand.com



A Real Estate Expert You Can Trust



Topography Map



COLBY WATSON

REALTOR®

Office: 601.898.2772 Cell: 601.688.8096 Colby@TomSmithLand.com



A Real Estate Expert You Can Trust



Soil Map



SOIL CODE	SOIL DESCRIPTION	ACRES	%	CPI	NCCPI	CAP
JkB	Jena-Kirkville-Kinston complex, 0 to 5 percent slopes, frequently flooded	150.6 3	68.59	0	61	6w
OrC2	Ora fine sandy loam, 5 to 8 percent slopes, eroded	59.88	27.27	0	39	3e
St	Stough fine sandy loam, 0 to 2 percent slopes	5.76	2.62	0	34	2w
SmD2	Smithdale fine sandy loam, 8 to 15 percent slopes, eroded	3.34	1.52	0	70	4e

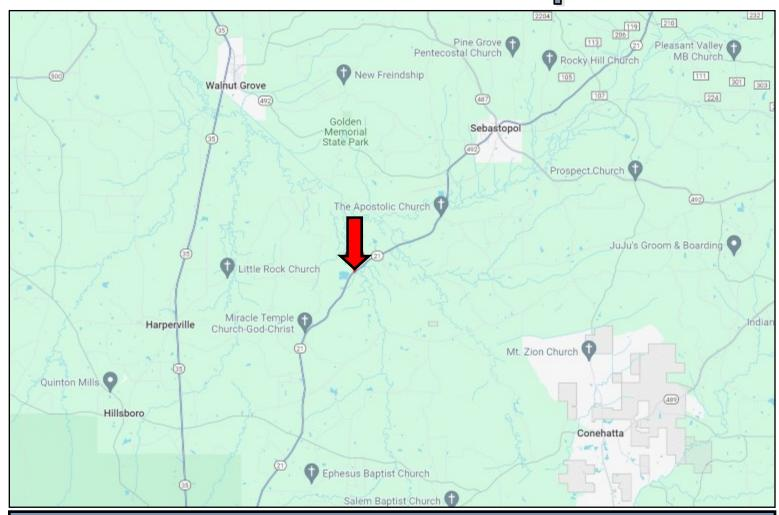
COLBY WATSON REALTOR®

Office: 601.898.2772 Cell: 601.688.8096 Colby@TomSmithLand.com





Directional Map



<u>DIRECTIONS FROM I-20 AND HWY 35 IN FOREST MS</u>: Take exit 88 towards Forest. Turn left onto Hwy 35 and travel 3.2 miles. Turn right onto Hwy 21 and travel 11.4 miles. The property will be on your right. 11281 Highway 21 Forest, MS, 39074 <u>GOOGLE MAP LINK</u>



COLBY WATSON

REALIOR,

Office: 601.898.2772 Cell: 601.668.8096 Colby@TomSmithLand.com



A Real Estate Expert You Can Trust

TomSmithLandandHomes.com

2011-2023 BEST BECKERAGES