LAND FOR SALE





LISTING AGENTS:

BRUCE DODSON, AFM

C: (308) 539-4455 | E: Bruce@AgriAffiliates.com

BART WOODWARD, ARA

C: (308) 233-4605 E: Bart@AgriAffiliates.com

Bonnie Downing, Bryan Danburg, Dallas Dodson, Chase Dodson, D.J. Lunkwitz, Don Walker, Brad Atkins, Dave Masek, Faith Correll



North Platte, NE • AgriAffiliates.com • 308.534.9240



Information contained herein was obtained from sources deemed reliable. We have no reason to doubt the accuracy, but the information is not guaranteed. Prospective Buyers should verify all information. All maps provided by Agri Affiliates, Inc. are approximations only, to be used as a general guideline, and not intended as survey accurate. As with any agricultural land, this property may include noxious weeds. Agri Affiliates, Inc. and all agents are acting as Agent of the Seller.



PROPERTY INFORMATION

LEGAL DESCRIPTION:	SW1/4 and Part SE1/4 of Section 9, that part lying South of Highway 20 in N1/2SW1/4 and Part S1/2SW1/4 lying South of Highway 20 right of way Section 10, NW1/4 Section 15, NE1/4 Section 17-T30N-R24W. And A tract on Part SE1/4 Section 34, All of Section 35-T30N-R24W; S1/2S1/2 Section 1, All of Section 2, E1/2E1/2 less a tract Section 3, NE1/4 & E1/2NW1/4 Section 11, N1/2 Section 12-T29N-R24W of the 6th P.M. in Brown County, Nebraska
LOCATION:	North Pivots are located directly off of Highway 20, approximately $3\frac{1}{2}$ miles west of Johnstown. South Pivots are located approximately $1\frac{1}{2}$ miles west of Johnstown on Highway 20 and approximately $3\frac{1}{2}$ miles south on 419th Rd/Southwest Rd.
ACRES & TAXES:	3,042 Total Acres 2023 Taxes Payable in 2024: \$76,688.24
LAND USE:	1,935 Irrigated Acres, as reported by the county assessor 14 Center Pivots 954 Grass Acres
NATURAL RESOURCES DISTRICT (NRD):	Contains 2,185.44 certified irrigated acres with the Middle Niobrara NRD
WELL REGISTRATIONS:	South Pivots Contain Well Registrations: G-038124, G-038125, G-038126, G-038127, G-038322, G-038323, G-038324, G-038325, G-041575, G-041576, G-049511, G-062331, G-087378, G-091672, G-131693, G-131694, G-131695 North Pivots Contain Well Registrations: G050738, G-050739, G-050740, G-050742, G-119351
PRICE:	\$8,880,000.00 PRICE REDUCED \$8,460,000.00

Harness the potential of Johnstown Farm with its location, irrigation infrastructure, and natural resources to support various agricultural activities.

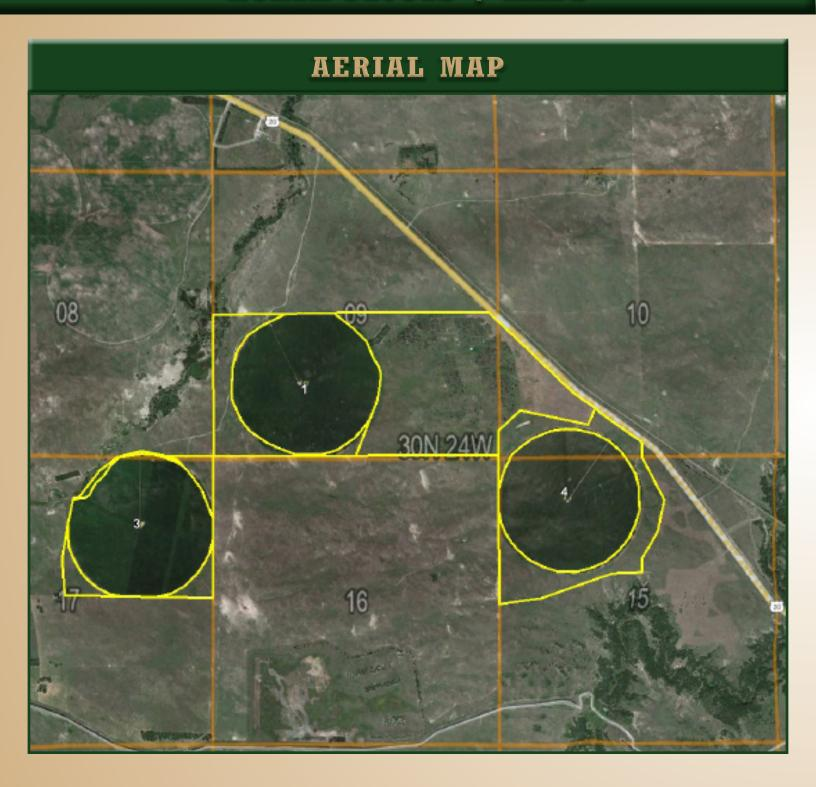


LOCATION & MAPS



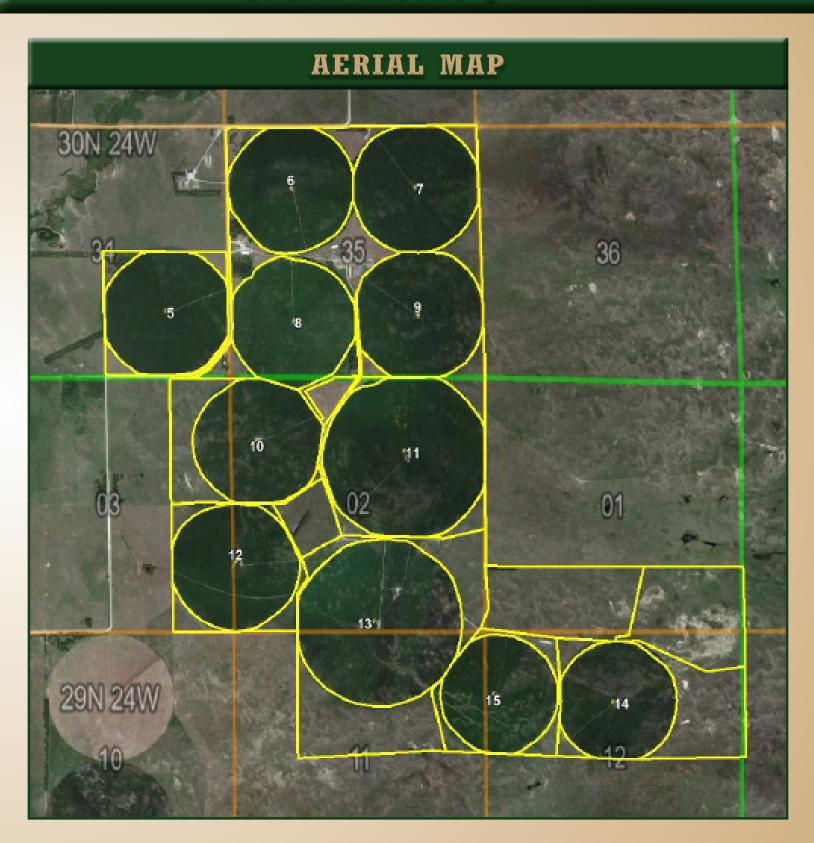


NORTH PIVOTS | MAPS



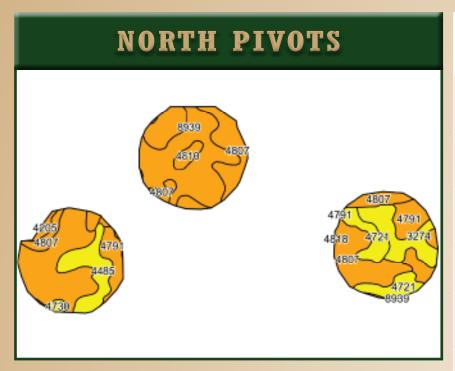


SOUTH PIVOTS | MAPS





SOIL MAPS & INFORMATION



SOUTH PIVOTS
4862 8925 4850 4545 8939 4820 4545 8925 4862 4545
9004 4650 4858 4545 4858 4806 9004 4650 4351 4370 9016 4545
4806 4858 4345 4806 4858 4351
4858 4662 4745 4746 4545
4858 4563 4858 4792 4545 4806 4792 4800 60 4792

Soil Description	Acres	Percent of field	Nonirr Class Legend	Non Irr Class *c	"Irr Class *c"
Valentine Complex, 0 to 24 percent slopes, moist	1109.71	57.7%		Vle	
Elsmere Complex loamy fine sand, 0 to 3 percent slopes	413.62	21.6%		IVw	IVw
Tryon loamy fine sand, 0 to 3 percent slopes	76.90	4.0%		Vw	
Ipage loamy fine sand, 0 to 3 percent slopes	108.00	5.6%		IVe	IVe
Oneill Complex sandy loams, 2 to 6 percent slopes	46.77	2.4%		IVe	IVe
Simeon, Almeria loamy sand, 0 to 3 percent slopes	48.70	2.6%		VIs	IVs
Pivot, Dunday, Anselmo, Libory loamy sand, 0 to 3 percent slopes	107.28	5.5%		IVe	llle
Oneill fine sandy loam, 0 to 2 percent slopes	4.78	0.2%		IIc	lls
Sandose loamy fine sand, 0 to 3 percent slopes	2.76	0.1%		Ille	IIIe
Loup fine sandy loam, 0 to 1 percent slopes	1.93	0.1%		Vw	





IRRIGATION EQUIPMENT INFORMATION

	WELL		٩	PIVOT	POWER UNIT	INIT		GEAR		PUMP		GENERATOR	
PIVOT#	# MELL#	TOWERS	BRAND	IRRIGATION PACKAGE	TYPE	FUEL TANK CAPACITY	GEAR BRAND	Η	GEAR SERIAL#	PUMP BRAND	PUMP Serial#	BRAND	LIVESTOCK WELL/PIPELINE
1	G-050739	11	REINKE	TOP MOUNT	ISUZU DIESEL (1)	2-2000 gal	AMARILLO	100	310839	AMERICAN TURBINE	204458-08	LIMA	
7	E-030738	MIN	¥	¥	WH	VM	YEN	WH	MAR	¥¥	¥	YON	ž
9	G-050742	8	VALLEY	TOP MOUNT/RAIN BIRD	ISUZU DIESEL (2)	2-2000 gal	AMARILLO	125	NOT VISIBLE	SARGENT	NE01A045	LIMA	G-119351
4	B-050740	8	WLEY	TOP MOLINTRIAN BIRD	(i) Tessaro rizinsi	2-2000 gal	GIRPANA	100	NDT VENELE	NOTVERRE	MV3788-07	VMIT	LMESTOCK WELL
2	G-038322	8	VALLEY	FLEX DROPS	(z) TESEIO NZNSI	1000 gal	RANDOLPH			WORTHINGTON		TIMA	LIVESTOCK WELL
4	G-DEB127	8	WILEY	FLEX DROPS	Buzu oreset. (2)	2000/1000 gal	ALLANIELD	=	320213	WLR	K72101	UMA	DOMESTIC WIBLE G-081672
7	G-038124	8	VALLEY	FLEX DROPS	(z) TESEIO NZNSI	2000/1000 gal	AMARILLO	08	346869	MLR	K72102	WIT	DOMESTIC WELL G-131695
•	G-03B12B	8	WLEY	FLEX DROPS	(න් පහසා ගනක	рей сосилоск	GTENNIN	8	NDT VEHE	N/M	Krzatka	WII	LNESTOCK WELL G-131894
6	G-038125	8	VALLEY	FLEX DROPS	ISUZU DIESEL (1)	1000 gal	AMARILLO	09	241051	WLR	K720104	LIMA	LIVESTOCK WELL G-131693
₽	E-049511	6	WLEY	FLEX OROPS	(න් පහසා ගනක	рб содлоск	натроми	I	NDT VESREE	MOTVERBE	MA-59431-0	VMIT	PPETANK
11	G-038323	6	VALLEY	FLEX DROPS	(z) TESEIT (Z)	2000/1000 gal	RANDOLPH	125	D-006047	WORTHINGTON	703	TIMA	PIPETANK
12	B-M1576	8	WALLEY	SHOND XELF	(න් පනයා ගනක	рб шаглах	G I I I I I I	1801	310845	IAYNE		VMIT	PIPETANK
13	G-087378	6	VALLEY	FLEX DROPS	JOHN DEERE DIESEL (1)	2000/1000 gal	AMARILLO	200	NOT VISIBLE	LAYNE	237220-15	PINA	PIPETANK
7	B-062331	8	WILEY	FLEX DROPS	නියා බනපැති	XIDO/IDOD gal							PPELNE TANKAT PROT PORT
15	G-038325	8	VALLEY	FLEX DROPS	(1) IBSBIO NZNSI	2000/1000 gal	RANDOLPH	NOT VISIBLE	NOT VISIBLE	WORTHINGTON		LIMA	PIPELINE TANK
					RJ- RADMTOR					MAR- MESTERSANDARALER	D ROLLER		










Steel Bins

(4) Without drying, 30'x59'

(1) Without drying, 15'x29'

SOUTH PIVOTS | BUILDING SITES







North Platte, NE • AgriAffiliates.com • 308.534.9240