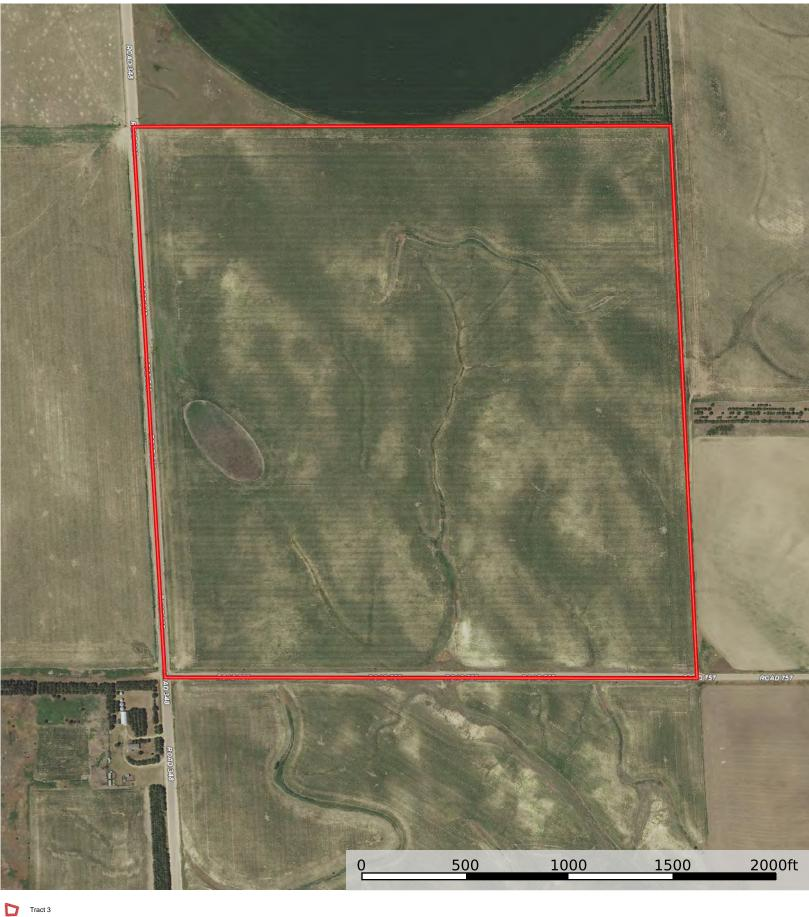
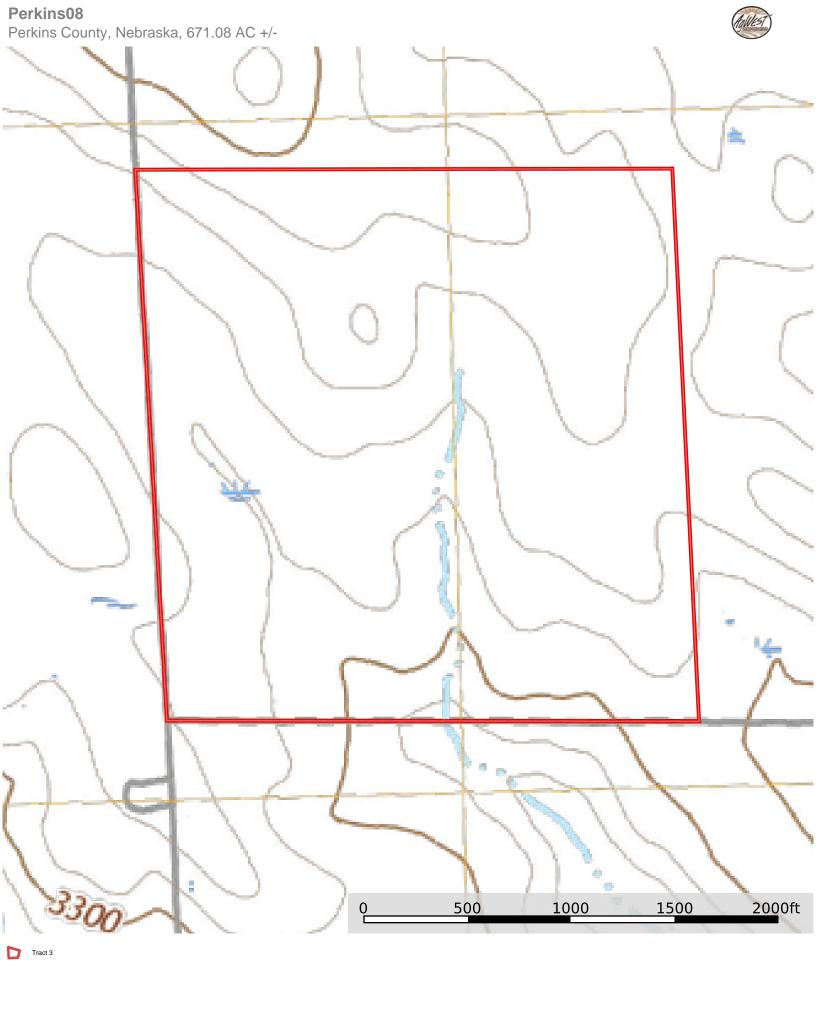
# Perkins08

Perkins County, Nebraska, 671.08 AC +/-





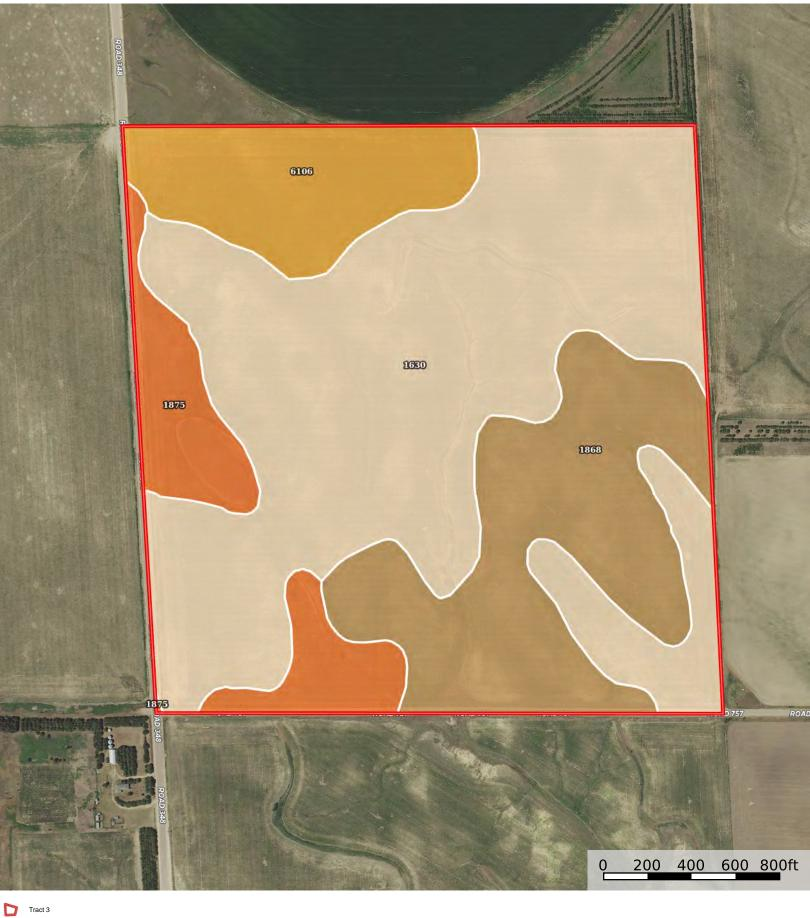




# Perkins08

Perkins County, Nebraska, 671.08 AC +/-







### Tract 3 158.19 ac

SOIL CODE	SOIL DESCRIPTION	ACRES	%	СРІ	NCCPI	CAP
1630	Keith silt loam, 3 to 6 percent slopes, eroded	89.39	56.51	0	49	3e
1868	Ulysses-Sulco silt loams, 3 to 6 percent slopes, eroded	36.3	22.95	0	48	3e
6106	Sarben loamy very fine sand, 6 to 9 percent slopes	17.88	11.3	0	37	4e
1875	Woodly fine sandy loam, 0 to 3 percent slopes	14.62	9.24	0	49	2e
TOTALS		158.1 9(*)	100%	-	47.41	3.02

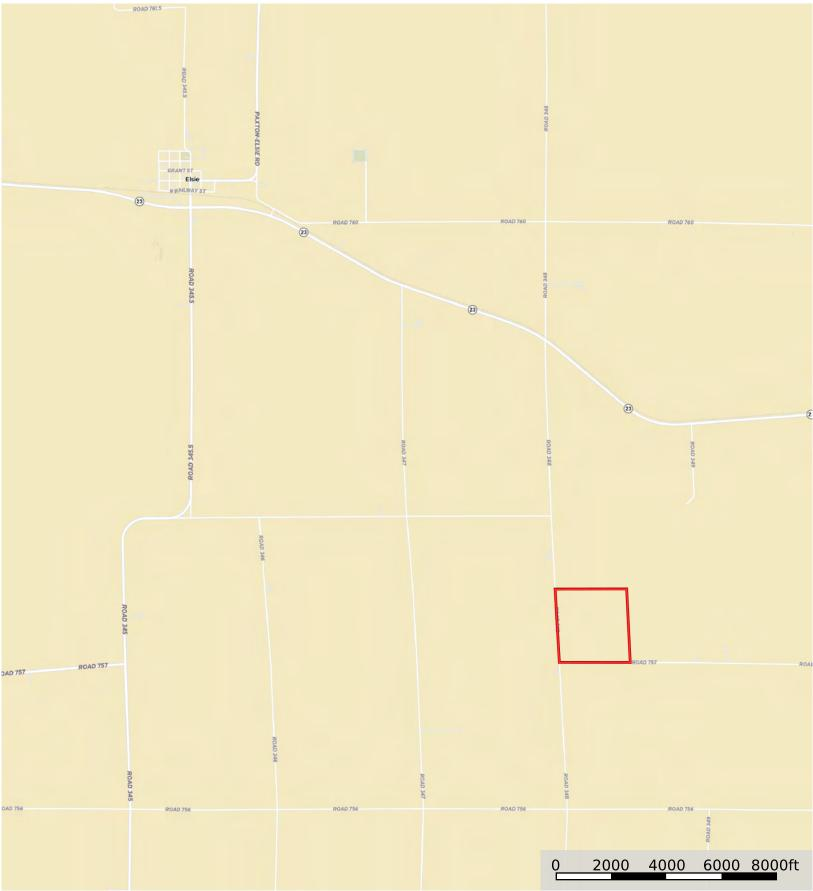
(\*) Total acres may differ in the second decimal compared to the sum of each acreage soil. This is due to a round error because we only show the acres of each soil with two decimal.



## Perkins08-3

Perkins County, Nebraska, 158.3 AC +/-









# Perkins08-3

Perkins County, Nebraska, 158.3 AC +/-





