16+/- SURVEYED ACRES in Copiah County, MS



Take a look at this 16+/- acre property nestled in the Stronghope Community of Copiah County, MS. Offering an array of possibilities, this property is perfect for recreational enjoyment or building your dream home. The small pond offers a great place to build or just do a little fishing while valuable timber resources and convenient road frontage along Monticello Road, this fantastic property ensures accessibility and natural beauty. Situated within the Wesson School District, this is a place to build a home and embrace rural living at its finest. Call Clif to schedule your private showing today!

<u>Directions from the intersection of Sylvarena Road and I-55 in Wesson, MS</u>: Take Exit 51 (Sylvarena Rd) and travel east on Sylvarena Road for 1.5 miles. Turn left onto Lowery Road and travel 1.7 miles. Turn right onto Hwy 51 and travel .2 miles. Turn left onto Bahala Road and travel .4 miles. Turn left onto Beauregard Road and travel 9.8 miles. Turn left onto Monticello Road and travel for .9 miles. Turn left to remain on Monticello Road and travel 1 miles The properties will be on both sides of the road.



GOOGLE MAP LINK

CLIF **CANNON**

REALTOR

Office: 601.990.5070 Cell: 601.565.1070 Clif@TomSmithLand.com



A Real Estate Expert You Can Trust

TomSmithLandandHomes.com

2011-2023 BEST BROKERAGES













CLIF CANNON

REALTOR®

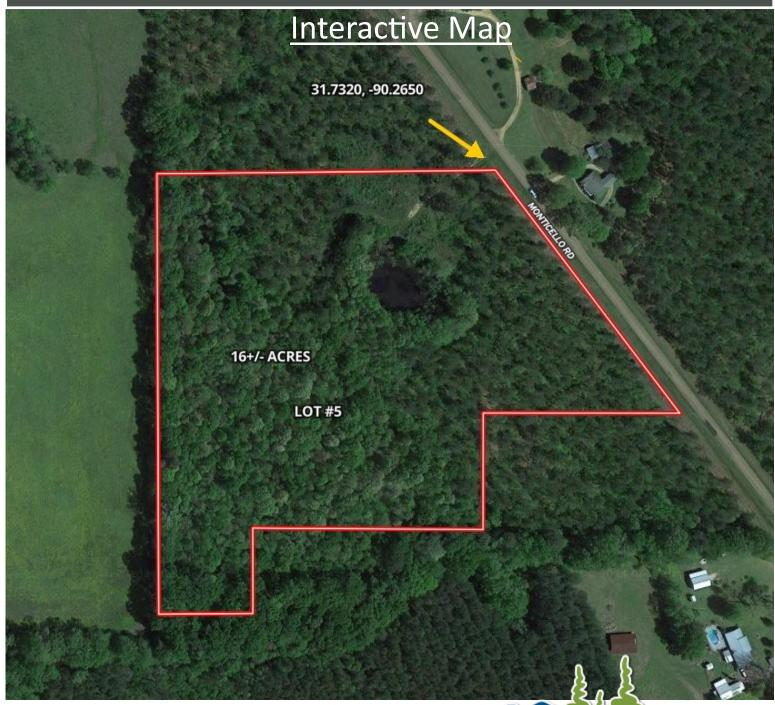
Office: 601.990.5070 Cell: 601.565.1070 Clif@TomSmithLand.com



A Real Estate Expert You Can Trust TomSmithLandandHomes.com



Aerial Map



CLIF CANNON

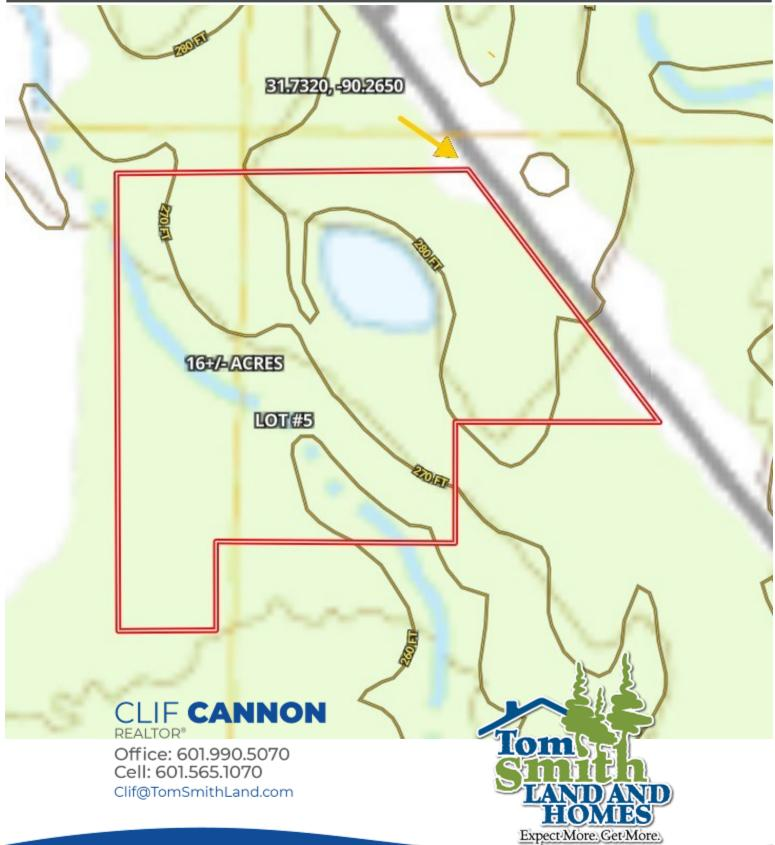
Office: 601.990.5070 Cell: 601.565.1070 Clif@TomSmithLand.com

A Real Estate Expert You Can Trust

TomSmithLandandHomes.com

Expect More. Get More.

Topographic Map

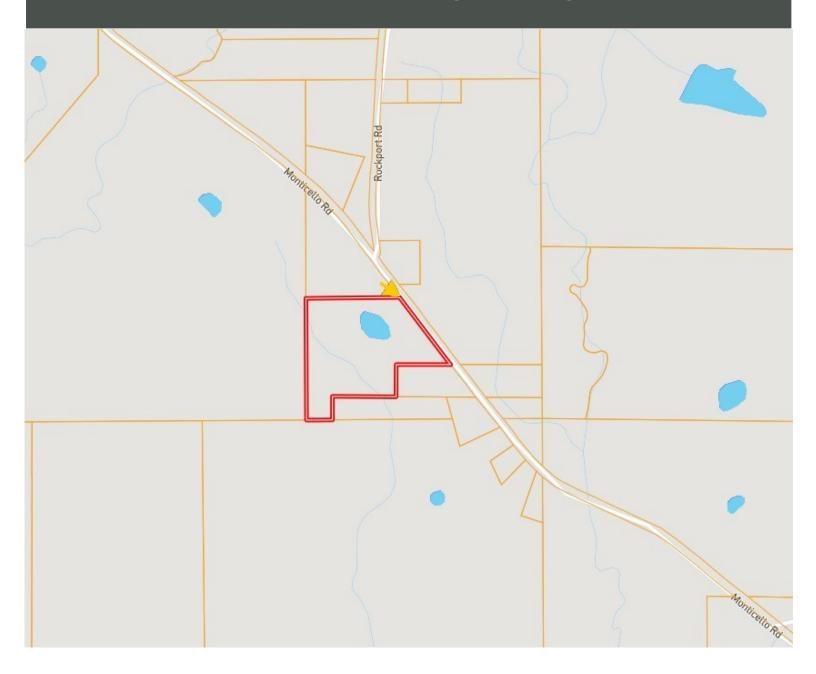


A Real Estate Expert You Can Trust

TomSmithLandandHomes.com



Ownership Map



CLIF CANNON REALTOR®

Office: 601.990.5070 Cell: 601.565.1070 Clif@TomSmithLand.com



A Real Estate Expert You Can Trust
TomSmithLandandHomes.com



Flood Map



CLIF CANNON REALTOR®

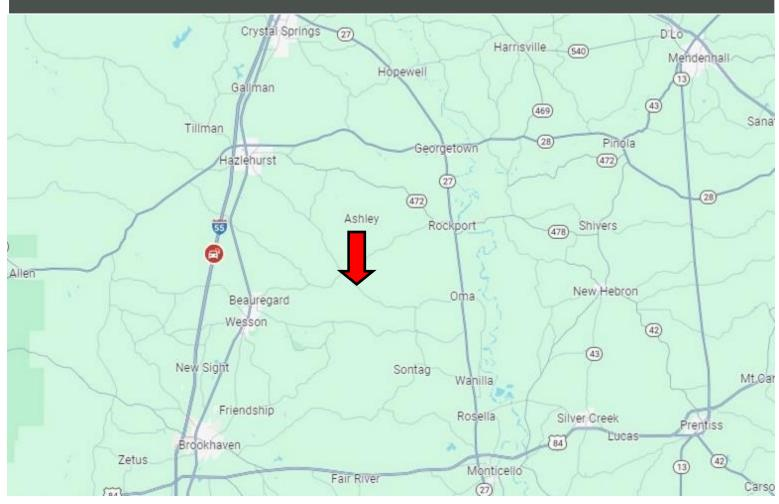
Office: 601.990.5070 Cell: 601.565.1070 Clif@TomSmithLand.com



A Real Estate Expert You Can Trust
TomSmithLandandHomes.com



Directional Map



Directions from the intersection of Sylvarena Road and I-55 in Wesson, MS: Take Exit 51 (Sylvarena Rd) and travel east on Sylvarena Road for 1.5 miles. Turn left onto Lowery Road and travel 1.7 miles. Turn right onto Hwy 51 and travel .2 miles. Turn left onto Bahala Road and travel .4 miles. Turn left onto Beauregard Road and travel 9.8 miles. Turn left onto Monticello Road and travel for .9 miles. Turn left to remain on Monticello Road and travel 1 miles The properties will be on both sides of the road.

GOOGLE MAP LINK



CLIF **Cannon**

realior'

Office: 601.990.5070 Cell: 601.565.1070 Clif@TomSmithLand.com



A Real Estate Expert You Can Trust

TomSmithLandandHomes.com

2011-2023 BEST BROKERAGES