

98 AC BEECHER FARM

E Indiana Avenue Beecher IL 60401

For more information contact:

Mark Goodwin 1-815-741-2226 mgoodwin@bigfarms.com

Goodwin & Associates Real Estate, LLC is an AGENT of the SELLERS.





County: Will

Township: Washington Gross Land Area: 98.41

Property Type: Agricultural Farmland
Possible Uses: Agricultural Production

Total Investment: \$1,073,100.00 **Unit Price:** \$10,950.00 per Acre

Productivity Index (PI): 118.7

Buildings: No Buildings

Zoning: A-1, Agriculture



98 acres of farmland available in Washington Township in Will County, IL. This property is located 4 miles to the east of Beecher, IL with the Indiana State Line just 1.2 miles to the east. Located on the south side of 303rd Street/E Indiana Avenue, the parcel has approximately 92 tillable acres with a Soil PI of 118.7 with soil mostly consisting of Askhum silty clay loam, Markham silt loam, and Beecher silt loam.

Nestled in the heart of Will County, Beecher, IL, has experienced remarkable growth, evolving into a vibrant community that seamlessly blends small-town charm with modern amenities. Boasting a picturesque landscape adorned with sprawling farmlands and lush greenery, Beecher offers residents a serene escape from the hustle and bustle of city life while providing easy access to urban conveniences. With a thriving economy rooted in agriculture and crop production, this quaint town has become an attractive destination for those seeking a connection to the land and a sustainable way of life. From its historic downtown district lined with quaint shops and eateries to its well-regarded schools and recreational facilities, Beecher presents an ideal setting for families, professionals, and retirees alike, promising a lifestyle of comfort, convenience, and unparalleled quality of life.





LISTING DETAILS

GENERAL INFORMATION

 Listing Name:
 98 AC Beecher Farm

 Tax ID Number/APN:
 22-23-19-100-003-0000

Zoning: Currently Zoned A-1, Agriculture

AREA & LOCATION

School District: Beecher CUSD 200U (K-12)

Location Description: This property is located in Washington Township, Will County, Illinois, located 4 miles east of

Beecher, IL and 1.2 miles from the Indiana state line off of 303rd Street/E Indiana Avenue.

Site Description: This property is mostly vacant farmland with some wooded area. The parcel forms a "U" shape

surrounding residential a residential property boarded by tree line.

Side of Street: This property is located on the south side of 303rd Street/E Indiana Avenue.

Highway Access: IL-1: 4 miles west

IL-50: 12.6 miles west I-57: 15 miles west

US-41: 4.4 miles east in Indiana

Road Type: All surrounding roads are asphalt/blacktop.

Property Visibility: The property is visible from 303rd Street/E Indiana Avenue.

Largest Nearby Street: 303rd Street/E Indiana Avenue

Transportation: The nearest Metra Train Station is 18.1 miles away to the northwest, University Park Station.

Midway Airport is located 47.6 miles away and O'Hare Airport 60.6 miles away.

LAND RELATED

Lot Frontage (Feet): The property has 1,452 feet of frontage on 303rd Street/E Indiana Avenue.

Tillable Acres: This property has approximately 92 tillable acres.

Buildings: No Buildings

Zoning Description: Currently Zoned A-1, Agriculture

Flood Plain or Wetlands: Please see included FEMA and Wetland Maps provided by Surety Maps.

Topography: Please see included topography maps provided by Surety Maps.

Soil Type: 32.9% Askhum silty clay loam (232A) 27.7% Markham silt loam (531C2)

24.6% Beecher silt loam (298B)

For a full report of soil types, please see included Soil Map provided by Surety Maps.

FINANCIALS

 Finance Data Year:
 2022 Tax Year, Payable 2023

 Real Estate Taxes:
 2022 Taxes, Paid 2023: \$2,664.26

 Investment Amount:
 \$1,073,100.00 or \$10,950.00 per acre

LOCATION

Address: E Indiana Avenue, Beecher, IL 60401

County: Will County





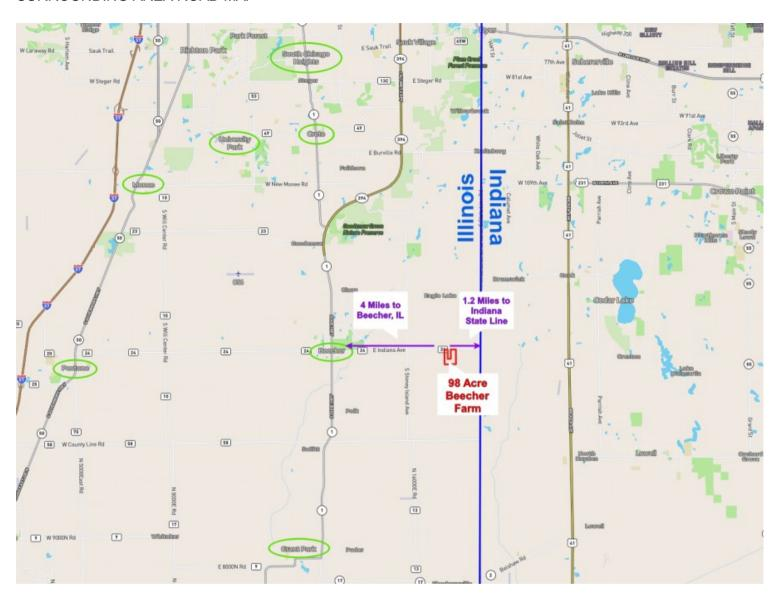
PROPERTY MAP







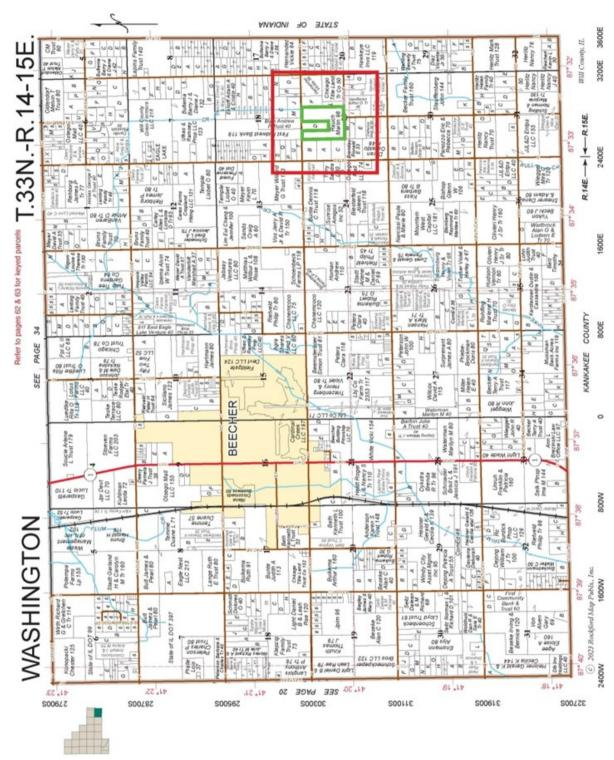
SURROUNDING AREA ROAD MAP





www.bigfarms.com

PLAT MAP

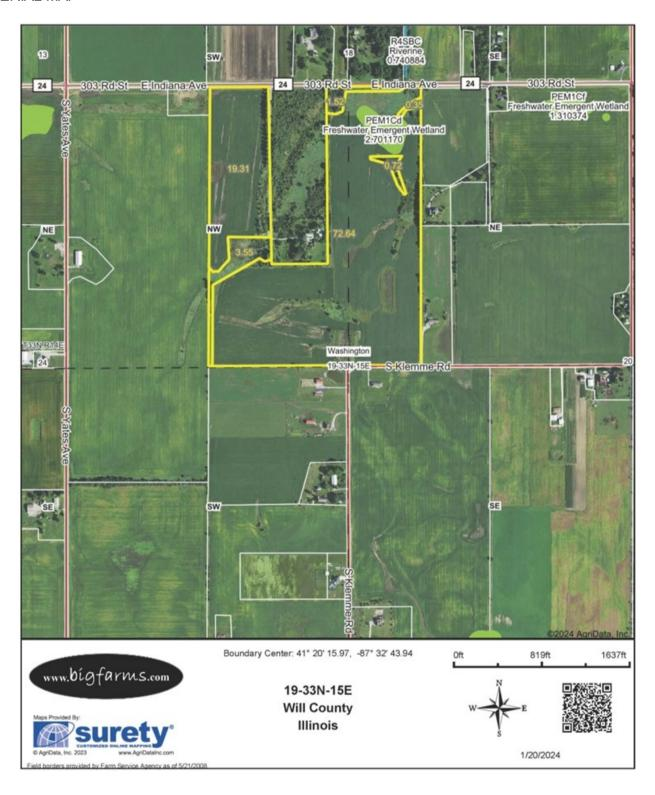


Plat Map reprinted with permission of Rockford Map Publishers, Inc.





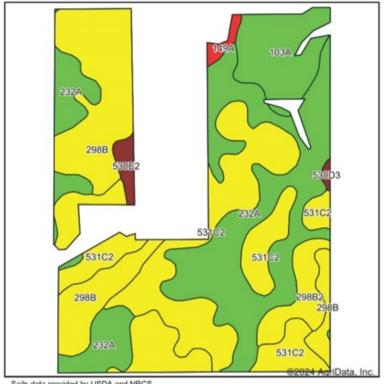
FSA AERIAL MAP

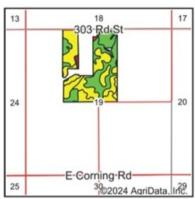






SOIL MAP





State: Illinois County: Will

19-33N-15E Location: Township: Washington

Acres: 91.95 Date: 1/20/2024







Soils data provided by USDA and NRCS.

Area Syn	nbol: IL197, Soil Area Version: 18							
Code	Soil Description	Acres	Percent of field	II. State Productivity Index Legend	Corn Bu/A	Soybeans Bu/A	Crop productivity index for optimum management	*n NCCPI Overall
**232A	Ashkum silty clay loam, 0 to 2 percent slopes	30.24	32.9%		**170	**56	**127	65
**531C2	Markham silt loam, 4 to 6 percent slopes, eroded	25.45	27.7%		**153	**49	**113	57
**298B	Beecher silt loam, 2 to 4 percent slopes	22.58	24.6%		**150	**50	**113	66
103A	Houghton muck, 0 to 2 percent slopes	7.80	8.5%		175	57	130	61
**298B2	Beecher silt loam, 2 to 4 percent slopes, eroded	3.78	4.1%		**144	**48	**108	61
**530E2	Ozaukee silt loam, 12 to 20 percent slopes, eroded	1.15	1.3%		**126	**39	**92	52
149A	Brenton silt loam, 0 to 2 percent slopes	0.71	0.8%		195	60	141	93
**530D3	Ozaukee silty clay loam, 6 to 12 percent slopes, severely eroded	0.24	0.3%		**127	**40	**92	41
				Weighted Average	159.3	52.1	118.7	*n 62.5

Table: Optimum Crop Productivity Ratings for Illinois Soil EFOTG are sourced from Bulletin 811 calculated Map Unit Base Yield Indices, and

adjusted (Adj) for slope, erosion, flooding, and surface texture. Publication Date: 02-08-2023

Crop yields and productivity (B811 EFOTG) are maintained at the following USDA web site: 2023 Illinois Soil Productivity and Yield Indices: https://efotg.sc.egov.usda.gov/#/state/IL/documents/section=2&folder=52809

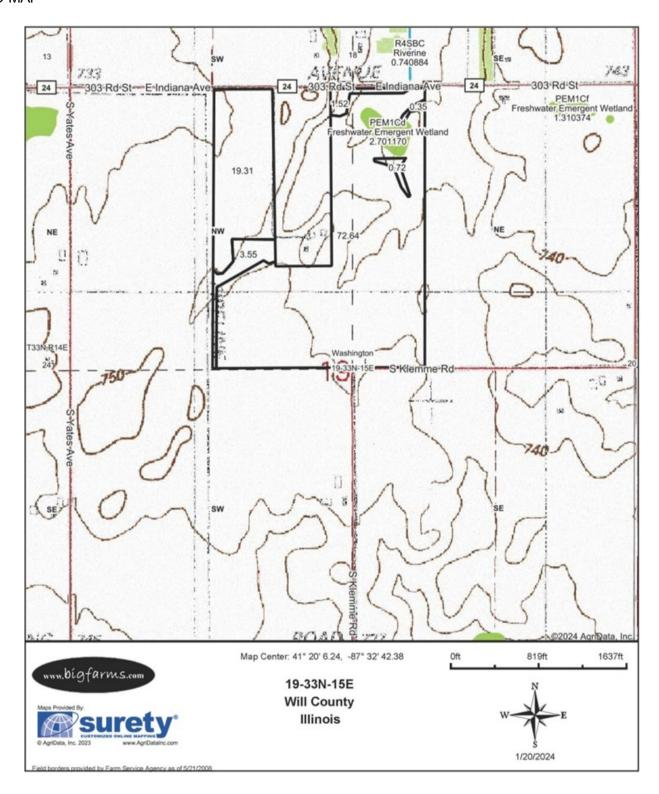
** Base indexes from Bulletin 811 adjusted for slope, erosion, flooding, and surface texture according to the II. Soils EFOTG

*n: The aggregation method is "Weighted Average using all components"





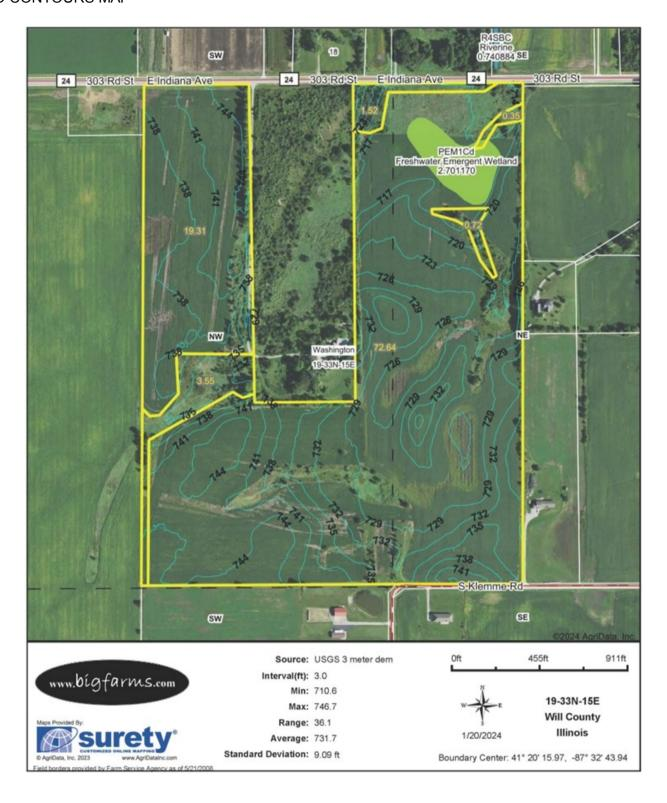
TOPO MAP







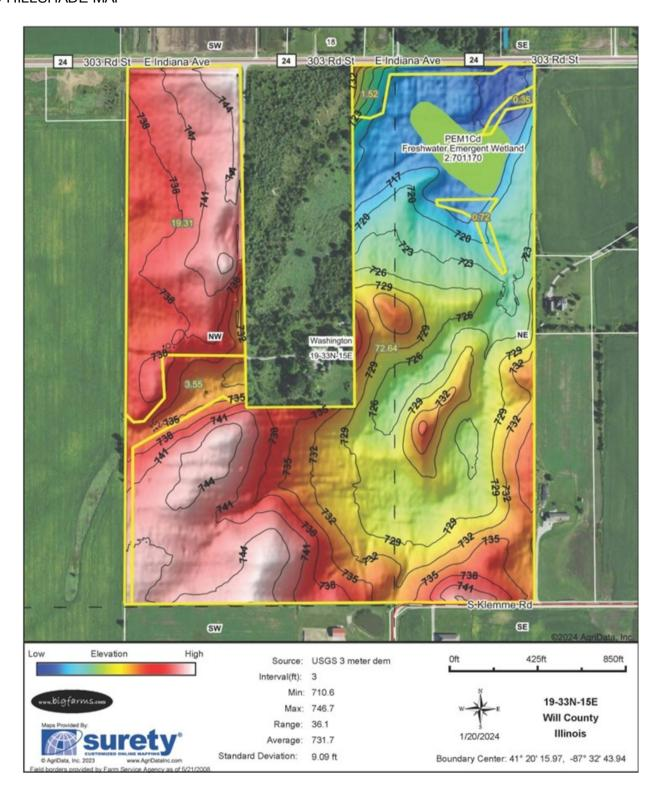
TOPO CONTOURS MAP







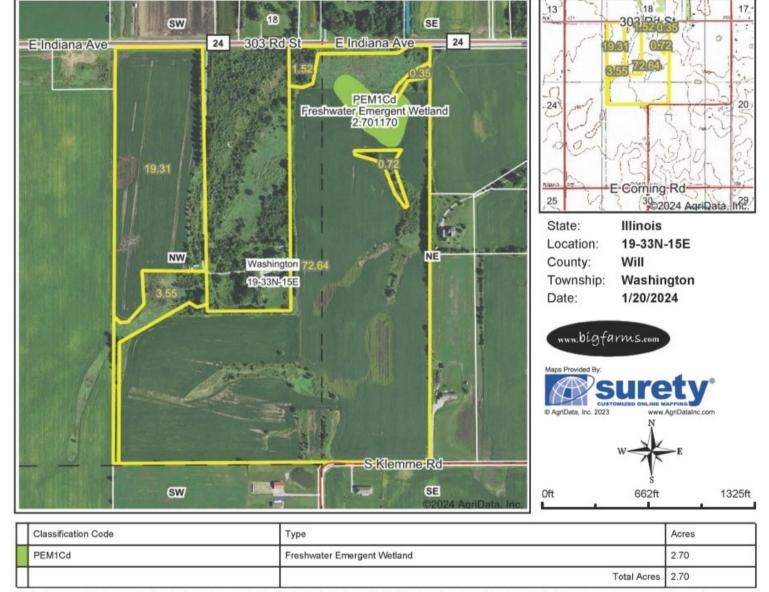
TOPO HILLSHADE MAP







WETLAND MAP

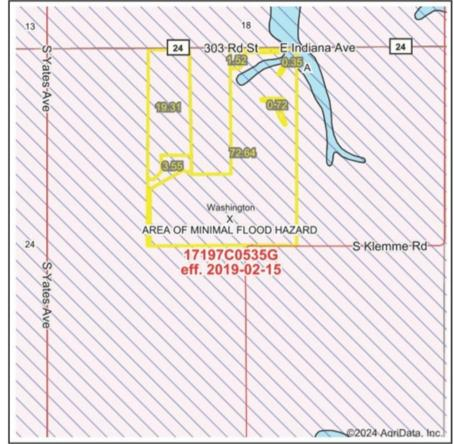


Data Source: National Wetlands Inventory website. U.S. Dol, Fish and Wildlife Service, Washington, D.C. http://www.fws.gov/wetlands/





FEMA MAP





Map Center: 41° 20' 6.24, -87° 32' 42.38

 State:
 IL
 Acres:
 98.09

 County:
 Will
 Date:
 1/20/2024

Location: 19-33N-15E Township: Washington







Name		Number	County		П	NFIP Participation		Acres	Percent
WILL COUNTY 170695		Will			Regular		98.09	100%	
							Total	98.09	100%
Map Change Date			ate		Case No.		Acres	Percent	
No								0	0%
Zone	SubType		Description			Acres	Percent		
Х	AREA OF MINIMAL FLOOD HAZARD				Outside 500-year Floodplain			95.59	97.5%
Α				100-year Floodplain			2.5	2.5%	
							Total	98.09	100%
Panel				Effective Date			Acres	Percent	
17197C0535G				2/15/2019			98.09	100%	
				-0			Total	98.09	100%





MARK GOODWIN PROFESSIONAL BIOGRAPHY

Goodwin & Associates Real Estate, LLC is an experienced Illinois land brokerage firm located in Shorewood, Illinois. We specialize in vacant land sales including farmland and commercial/residential development land. Managing Illinois Land Broker and owner, Mark Goodwin, has extensive background in both agriculture and Real Estate, which provides him the knowledge to effectively negotiate and close transactions.

Since 1996, Mark Goodwin has successfully provided brokerage services to landowners throughout the Midwest earning him the title of Accredited Land Consultant, (ALC) designated by the Realtors Land Institute. Throughout his life experiences Mark has acquired a unique background of understanding both the agricultural side of land sales as well as the development side and has made numerous valuable contacts with land owners, brokers and developers. Mark was awarded Illinois Land Broker of the Year in 2011 by the Illinois RLI Chapter.



AGENCY DISCLOSURE

Goodwin & Associates Real Estate, LLC has previously entered into an agreement with a client to provide certain real estate Illinois brokerage services through a Broker Associate who acts as that client's designated agent. As a result, **Broker Associate will not be acting as your agent but as agent of the seller**.

DISCLAIMER

These materials were prepared by Goodwin & Associates Real Estate, LLC, and contain selected information pertaining to the Property, and do not purport to be all-inclusive or to contain all of the information which prospective investors or users may desire. Additional information and an opportunity to inspect the Property will be made available upon request. Neither the Owner nor Goodwin & Associates Real Estate, LLC, nor any of their respective directors, officers, employees, shareholders or affiliates have made any representation or warranty, express or implied, as to the accuracy or completeness of this Presentation of any of its contents, and no legal commitment or obligation shall arise by reason of the Presentation or its contents. While we obtained the information above from sources we believe to be reliable, we have not verified the occupancy and make no guaranty, warranty or representation about it. It is submitted subject to the possibility of errors, corrections, change of price, or withdrawal without notice. If we have included projections, opinions, assumptions, or estimates they are for the purpose of example only, and may not represent current or future performance of the property. You, your tax, and legal advisers should conduct your own investigations of the property and the transaction.

