
3.9+/- Acre Investment / Homesite in Jones County , MS



Look at this 3.9+/- acre investment tract in the Mill Creek community just ten minutes west of Laurel in Jones County, MS. This tract is heavily wooded with a mix of mature hardwood and pine. With over nine-hundred feet of road frontage on Mill Creek Road and easy access to Hwy-84, this neat little property has multiple spots for a home. With power and community water available and no restrictions, this is a great opportunity for the right buyer.

Call Clif Cannon to schedule a viewing today!

2011-2022

BEST

BROKERAGE

Directions from the intersection of US-84 and I-59(exit 97) in Laurel, MS: Travel east on US-84 for 9.7 miles. Turn right onto Mill Creek Road and travel 500 feet. The property will be on the left.

Google Maps



CLIF CANNON, REALTOR® Clif@TomSmithLand.com 601.990.5070 office | 601.565.1070 cell



TomSmithLandandHomes.com



Aerial Map



Interactive Map

Call me today!



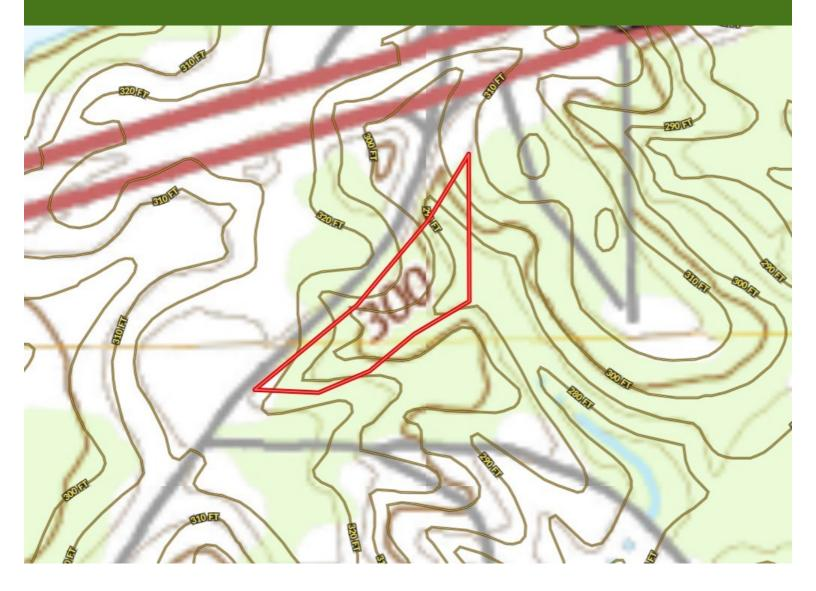
2011-2022

BEST





Topographic Map



Call me today!

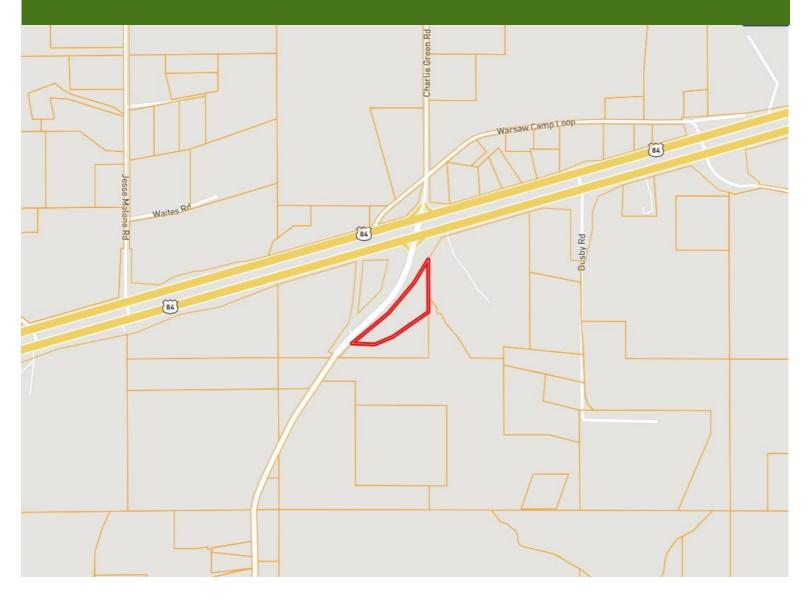


CLIF CANNON, REALTOR® Clif@TomSmithLand.com 601.990.5070 office | 601.565.1070 cell



TomSmithLandandHomes.com

Ownership Map



Call me today!

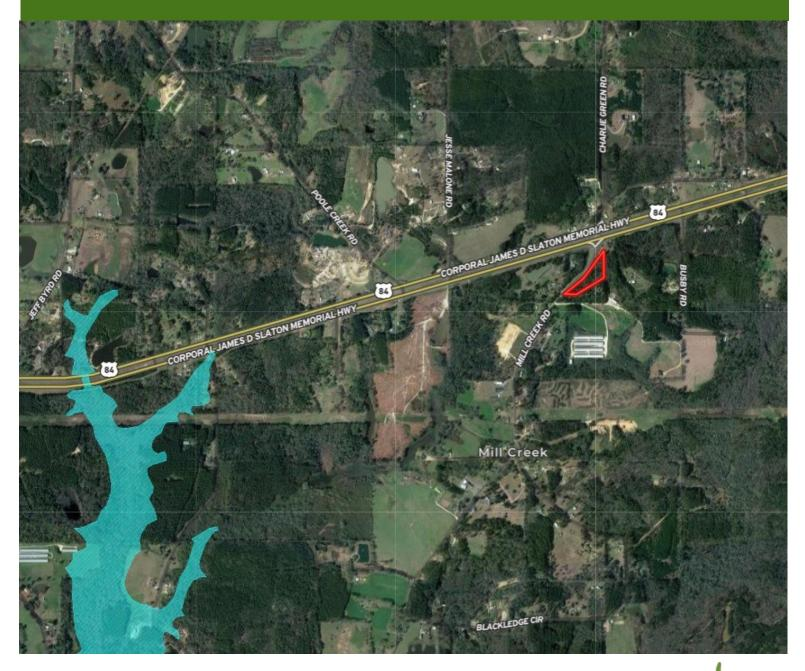


CLIF CANNON, REALTOR® Clif@TomSmithLand.com 601.990.5070 office | 601.565.1070 cell



TomSmithLandandHomes.com

Flood Map



Call me today!



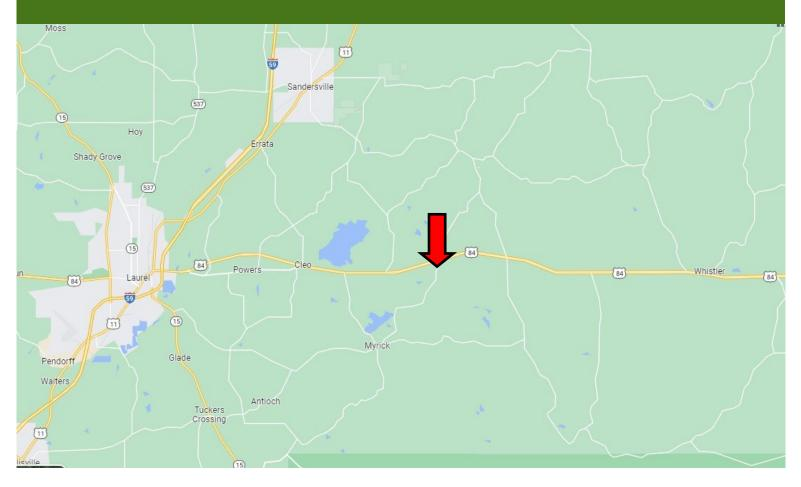
LindReport 2011-2022

BEST



TomSmithLandandHomes.com

Directional Map



Google Maps

Directions from the intersection of US-84 and I-59(exit 97) in Laurel, MS: Travel east on US-84 for 9.7 miles. Turn right onto Mill Creek Road and travel 500 feet. The property will be on the left.

000 Mill Creek Road Laurel, MS 39443

Call me today!



CLIF CANNON, REALTOR® Clif@TomSmithLand.com 601.990.5070 office | 601.565.1070 cell



TomSmithLandandHomes.com