CHARMING HOME WITH LAKE VIEWS on 2.61± Acres in Union County, MS

1022 Serenity Lane New Albany, MS 38652

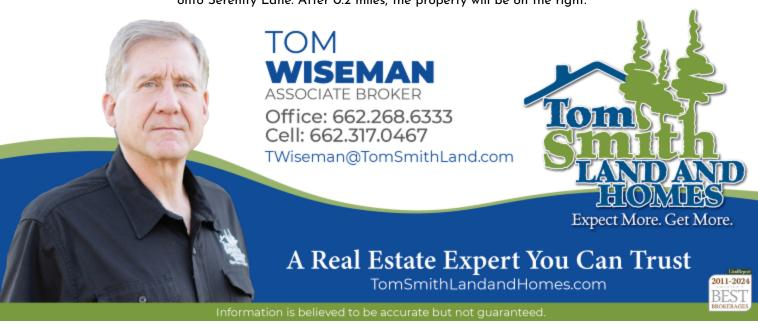


\$275,000

- 1,827 Sq. Ft. 3 Bed/2.5 Bath Home
- Situated on 2.61± Acres with Beautiful Lake Views
- Located in the Desirable Kingston Ridge Subdivision
- Spacious Living Room, Utility Room, and Combined Kitchen/Dining Area
- Vinyl Flooring, Carpet

- Central Heating/Cooling with Gas Log Fireplace
- Gas Backup Generator
- Recently Updated Roof
- Attached Two-Car Garage
- Covered Patio Overlooking a Large Wooded Lot with Wildlife

<u>Directions from the intersection of Hwy 15 and Hwy 178 in New Albany, MS</u>: Travel Hwy 178 east for 1.8 miles. Turn left onto Serenity Lane. After 0.2 miles, the property will be on the right.



This charming home is situated on two spacious lots spanning 2.61± acres with a beautiful lake view in the desirable Kingston Ridge Subdivision outside of New Albany in Union County. The well-maintained home, built in 1995, features 1,827 square feet of comfortable living space, including three bedrooms, two and a half bathrooms, a spacious living room, a utility room, and a combined kitchen and dining area. The interior features a combination of vinyl flooring and carpeting, a central heating and cooling system, and a cozy gas log fireplace. Additional features include a water softener, a gas backup generator for peace of mind, and a recently replaced roof. The attached two-car garage provides ample vehicle storage. Outside, the covered patio invites you to enjoy your morning coffee while enjoying the serene views of the wooded lot and local wildlife. A stove, dishwasher, and refrigerator are included with the home. For a private showing, contact Tom Wiseman today! *The owner is a licensed MS Real Estate Broker*.

CLICK HERE FOR THE VIRTUAL TOUR OF THE HOME





A Real Estate Expert You Can Trust!

TOM **WISEMAN**

SSOCIATE BROKER

O: 662.268.6333 C: 662.317.0467 TWiseman@TomSmithLand.com

TomSmithLandandHomes.com



Information is believed to be accurate but not guaranteed









A Real Estate Expert You Can Trust!

TOM WISEMAN ASSOCIATE BROKER

O: 662.268.6333 C: 662.317.0467 TWiseman@TomSmithLand.com











A Real Estate Expert You Can Trust!

TOM WISEMAN ASSOCIATE BROKER

O: 662.268.6333 C: 662.317.0467 TWiseman@TomSmithLand.com



AERIAL MAP



CLICK HERE FOR AN INTERACTIVE MAP LINK

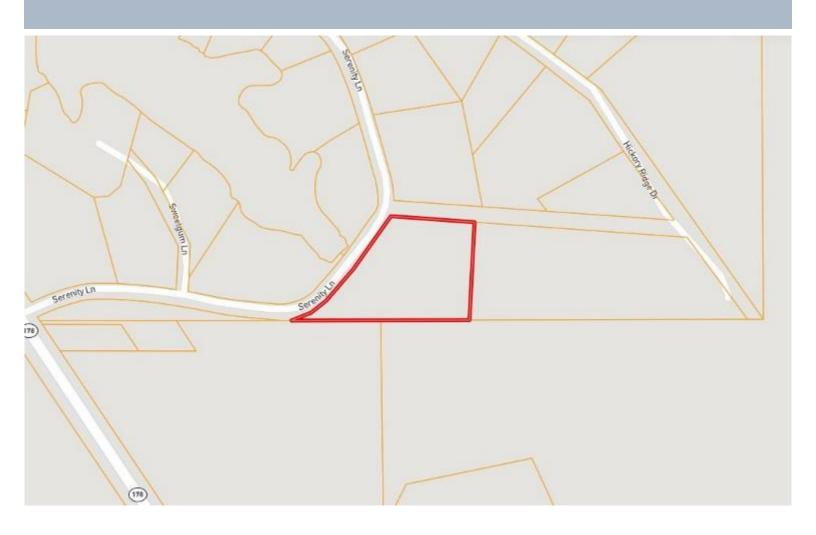
A Real Estate Expert You Can Trust!

TOM WISEMAN ASSOCIATE BROKER

O: 662.268.6333 C: 662.317.0467 TWiseman@TomSmithLand.com



OWNERSHIP MAP



A Real Estate Expert You Can Trust!

TOM WISEMAN ASSOCIATE BROKER

O: 662.268.6333 C: 662.317.0467 TWiseman@TomSmithLand.com



FLOOD MAP



A Real Estate Expert You Can Trust!

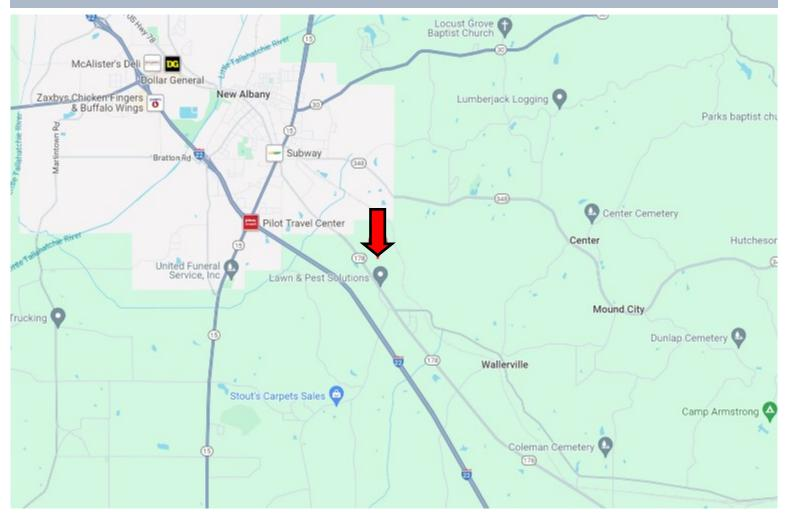
TOM WISEMAN ASSOCIATE BROKER

O: 662.268.6333 C: 662.317.0467

TWiseman@TomSmithLand.com



DIRECTIONAL MAP



<u>Directions from the intersection of Hwy 15 and Hwy 178 in New Albany, MS</u>: Travel Hwy 178 east for 1.8 miles. Turn left onto Serenity Lane. After 0.2 miles, the property will be on the right.

Address: 1022 Serenity Lane New Albany, MS 38652 GOOGLE MAP LINK

