

This Sunflower County property offers 50.5+/- acres of 9-year-old CRP land, food plots, a well-maintained road system, and the option to purchase an additional 99+/- acres of hardwoods. It also includes a renovated 3-bedroom, 1-bathroom camp house on Fox Road in Shaw, MS. The land is rich with wildlife, including deer, ducks, squirrels, and rabbits. There are also 8+/- acres of row crop, ideal for planting a deer food plot. The CRP contract has six years remaining, with annual payments of \$7,700 and the option to renew or opt-out once it ends. This property is a fantastic opportunity for hunters, with excellent growth potential.















A Real Estate Expert You Can Trust!

# ANTHONY STEEN

O: 662.441.2500 C: 662.645.5151 Anthony@TomSmithLand.com

















A Real Estate Expert You Can Trust!

# ANTHONY STEEN

O: 662.441.2500 C: 662.645.5151 Anthony@TomSmithLand.com





## AERIAL MAP

### Click for the Interactive Map



A Real Estate Expert You Can Trust!

#### ANTHONY STEEN

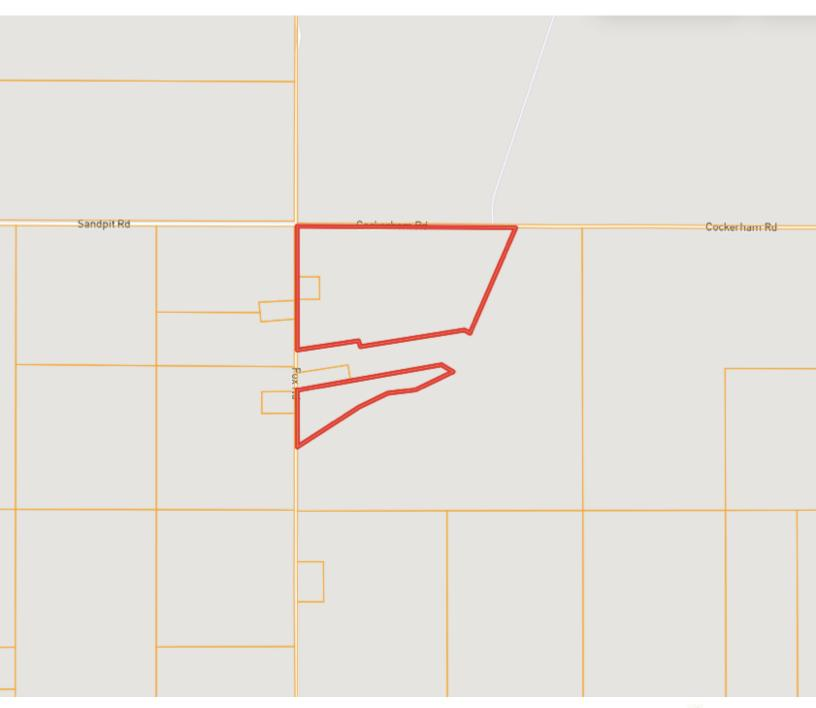
DEALTOR

O: 662.441.2500 C: 662.645.5151 Anthony@TomSmithLand.com





## OWNERSHIP MAP



A Real Estate Expert You Can Trust!

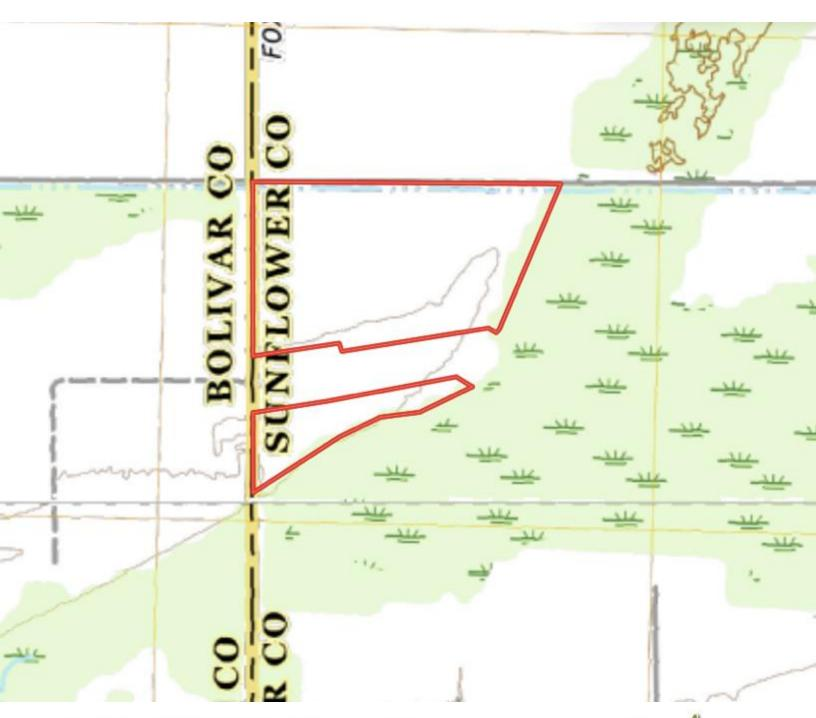
#### ANTHONY STEEN

DEALTOR

O: 662.441.2500 C: 662.645.5151 Anthony@TomSmithLand.com



# TOPOGRAPHY MAP



A Real Estate Expert You Can Trust!

### ANTHONY STEEN

DEALTOR

O: 662.441.2500 C: 662.645.5151 Anthony@TomSmithLand.com





# SOIL MAP



SOIL CODE	SOIL DESCRIPTION	ACRES	%	CPI	NCCPI	CAP
Dk	Dundee silt loam, 0 to 3 percent slopes, rarely flooded	16.65	31.59	0	87	2e
Fb	Forestdale silt loam, 0.5 to 3 percent slopes	14.13	26.81	0	65	3w
Fm	Forestdale silty clay loam, 0.5 to 3 percent slopes	9.71	18.42	0	65	3w
Dc	Dowling soils, overwash phases (sharkey)	7.66	14.53	0	43	4w
Db	Dowling clay (sharkey)	3.31	6.28	0	40	5w
Ae	Alligator silty clay, 0 to 0.5 percent slopes	0.85	1.61	0	49	3w
Fe	Forestdale silty clay loam, 0 to 3 percent slopes	0.3	0.57	0	65	3w
Dh	Dundee silt loam, 0 to 3 percent slopes, rarely flooded	0.08	0.15	0	87	2e
Dd	Dowling soils, overwash phases (sharkey)	0.05	0.09	0	43	5w
TOTALS		52.74( *)	100%		66.97	2.96

### A Real Estate Expert You Can Trust!

### ANTHONY STEEN

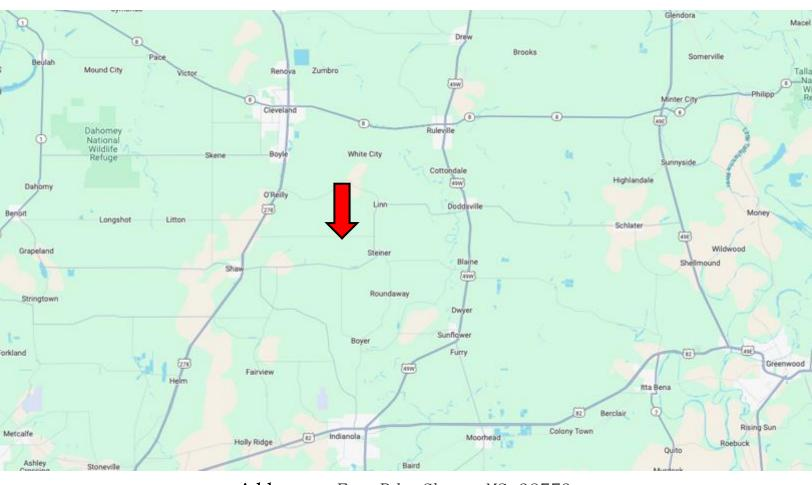
DEALTOR

O: 662.441.2500 C: 662.645.5151 Anthony@TomSmithLand.com





## DIRECTIONAL MAP



Address: Fox Rd, Shaw, MS 38773

<u>Directions from US-278 & MS-448 in Shaw, MS</u>: Travel east on US-278 E for 2.2 miles. Turn right onto Sandpit Rd and travel 5.5 miles. Turn right onto Fox Rd. After 0.1 miles, the property will be on the left. <u>Google Map Link</u>

