### PRIME COMMERCIAL LOT IN MCCOMB 16.87 ± Acres in Pike County, MS



This 16.87± acre lot in Pike County, MS, offers a rare investment opportunity along Interstate 55, featuring direct access via a signalized 4-way intersection at Smithdale Road and Pikes Point Place in McComb. With unmatched visibility and a combined traffic count of nearly 40,000 VPD, this site is primed for development. Positioned adjacent to Lowe's, the property is surrounded by top national retailers, including Chick-fil-A, Starbucks, McDonald's, ALDI, Hobby Lobby, Five Below, AT&T, Marshalls, Walmart, Ross, and Belk. The area also hosts regional distribution centers for Coca-Cola, Pepsi, and John Deere. With its prime location, high traffic exposure, and thriving retail environment, this lot is ideal for big-box retailers, fast-casual dining, hotels, entertainment venues, or mixed-use development. Don't miss this chance to secure a premier development-ready lot in one of Mississippi's most strategic retail corridors. Contact us today for more information!



DALE WILDS REALTOR®

O: 601.898.2772 | C: 662.715.7109 Dale@TomSmithLand.com







DAVID BELDEN ALC®, REALTOR®

O: 601.898.2772 | C: 601.415.3884 DBelden@TomSmithLand.com











### DALE WILDS REALTOR®

O: 601.898.2772 | C: 662.715.7109 Dale@TomSmithLand.com



### DAVID BELDEN

O: 601.898.2772 | C: 601.415.3884 DBelden@TomSmithLand.com







O: 601.898.2772 | C: 662.715.7109 Dale@TomSmithLand.com



DAVID BELDEN ALC®, REALTOR®

O: 601.898.2772 | C: 601.415.3884 DBelden@TomSmithLand.com



# **AERIAL MAP**



### **CLICK HERE FOR THE LANDID INTERACTIVE MAP**



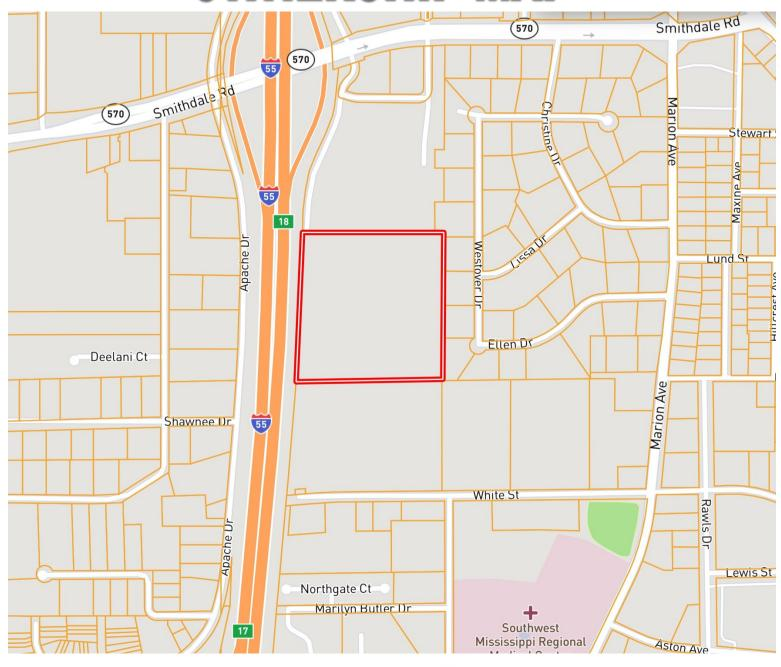
DALE WILDS

O: 601.898.2772 | C: 662.715.7109 Dale@TomSmithLand.com DAVID BELDEN ALC®, REALTOR®

O: 601.898.2772 | C: 601.415.3884 DBelden@TomSmithLand.com



### OWNERSHIP MAP





O: 601.898.2772 | C: 662.715.7109 Dale@TomSmithLand.com



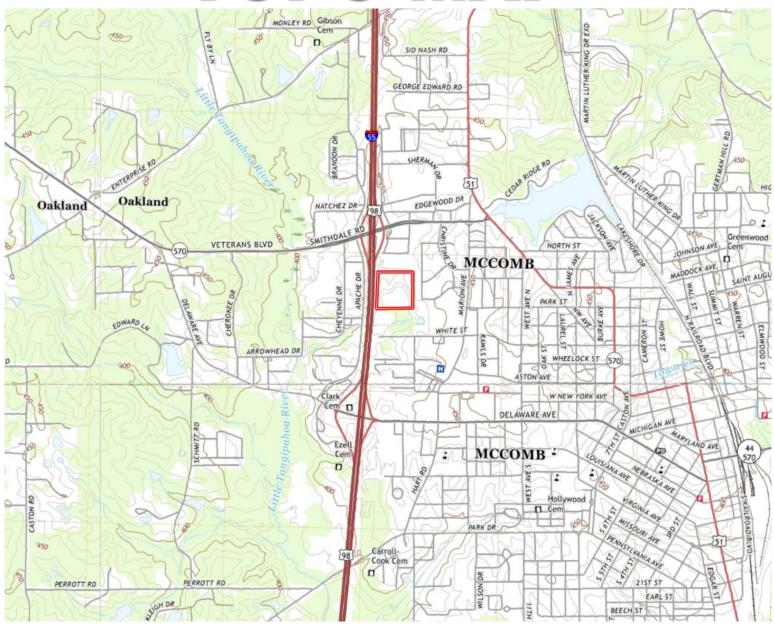
DAVID BELDEN

ALC®, REALTOR®

O: 601.898.2772 | C: 601.415.3884 DBelden@TomSmithLand.com



## TOPO MAP





O: 601.898.2772 | C: 662.715.7109 Dale@TomSmithLand.com



DAVID BELDEN ALC®, REALTOR®

O: 601.898.2772 | C: 601.415.3884 DBelden@TomSmithLand.com



# SOIL MAP



SOIL CODE	SOIL DESCRIPTION	ACRES	%	CPI	NCCPI	CAP
OrC2	Ora-Ruston complex, 5 to 8 percent slopes, eroded	13.04	77.43	0	41	3e
BhB2	Brookhaven silt loam, 2 to 5 percent slopes, eroded (bude)	3.73	22.15	0	63	3e
Gp	Gravel pit	0.07	0.42	0		



DALE WILDS REALTOR®

O: 601.898.2772 | C: 662.715.7109 Dale@TomSmithLand.com DAVID BELDEN ALC®, REALTOR®

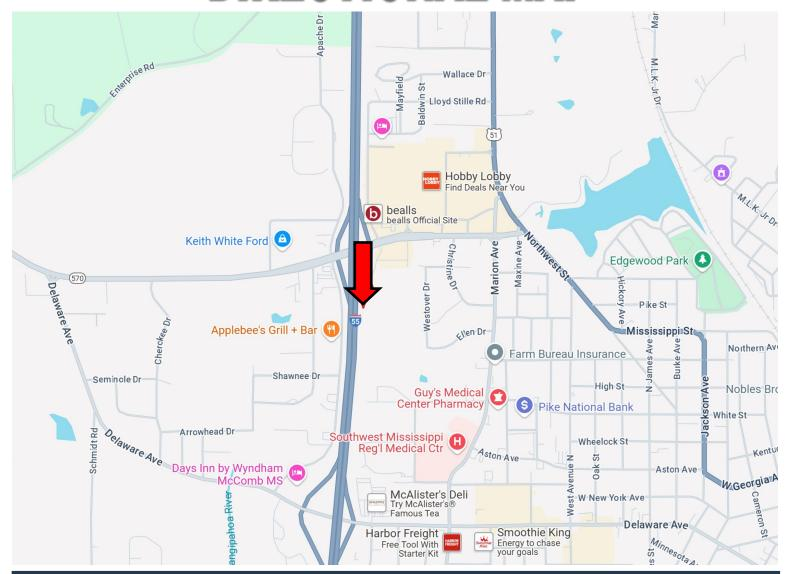
O: 601.898.2772 | C: 601.415.3884 DBelden@TomSmithLand.com

### TomSmithLandandHomes.com

Expect More. Get More.



## DIRECTIONAL MAP



<u>Directions from I-55 in McComb, MS</u>: Take exit 18 for Hwy 570/Veterans Blvd towards McComb. Travel east on MS-570/Smithdale Rd for 0.2 miles. Take the next immediate right onto Pike Point Pl. The property will be directly ahead at the end of the road. <u>GOOGLE MAP LINK</u>



O: 601.898.2772 | C: 662.715.7109 Dale@TomSmithLand.com



DAVID BELDEN ALC®, REALTOR®

O: 601.898.2772 | C: 601.415.3884 DBelden@TomSmithLand.com

