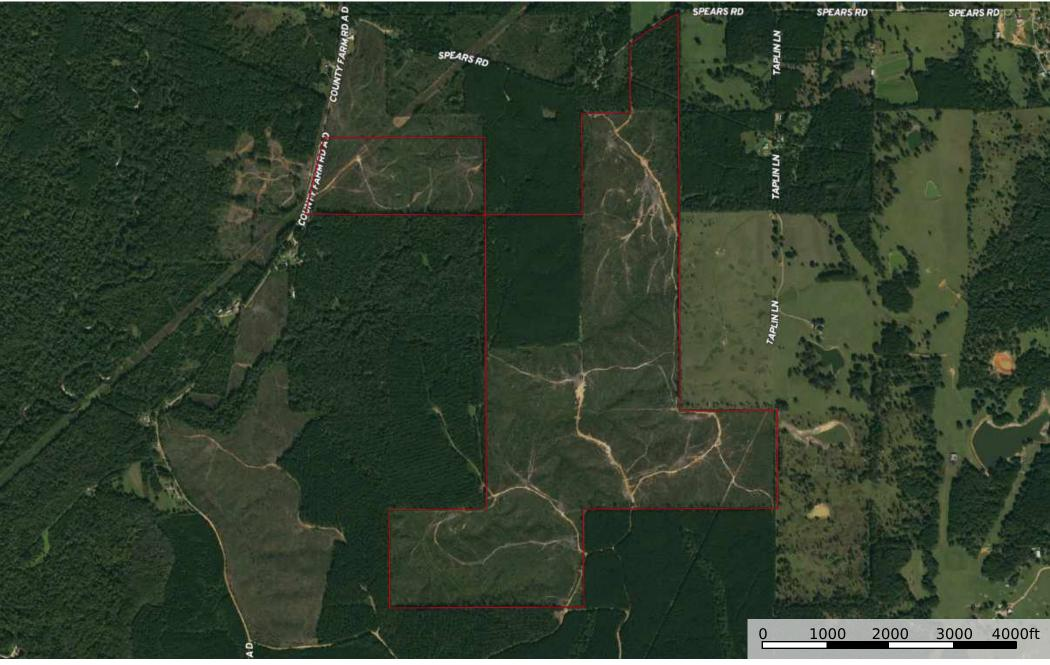
Anderson County Farm/Spears Rd

Amite County, Mississippi, 507 AC +/-







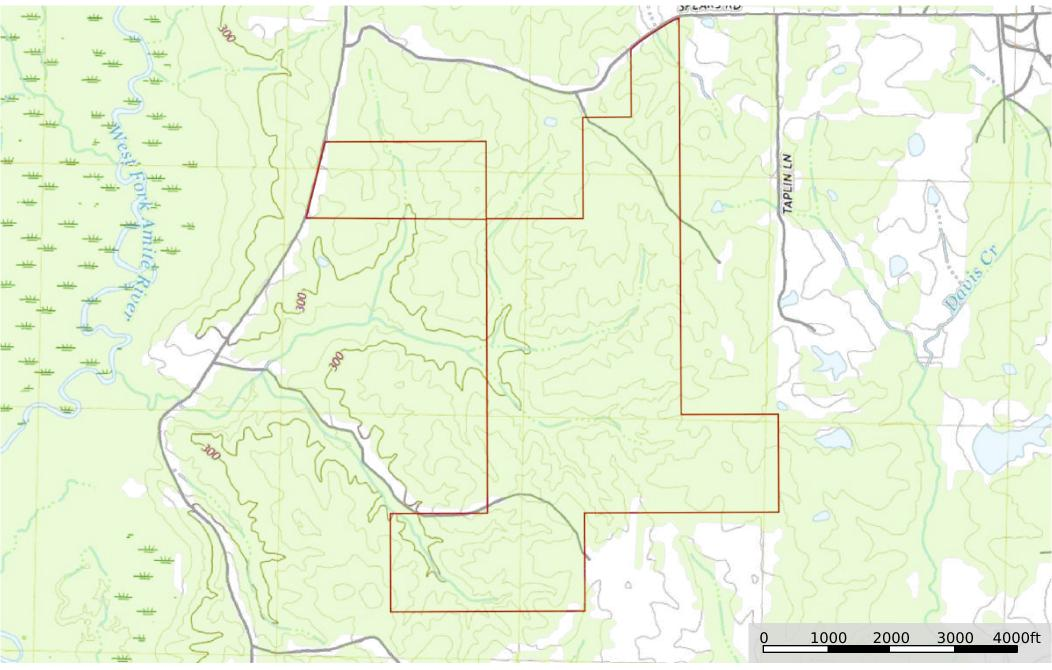




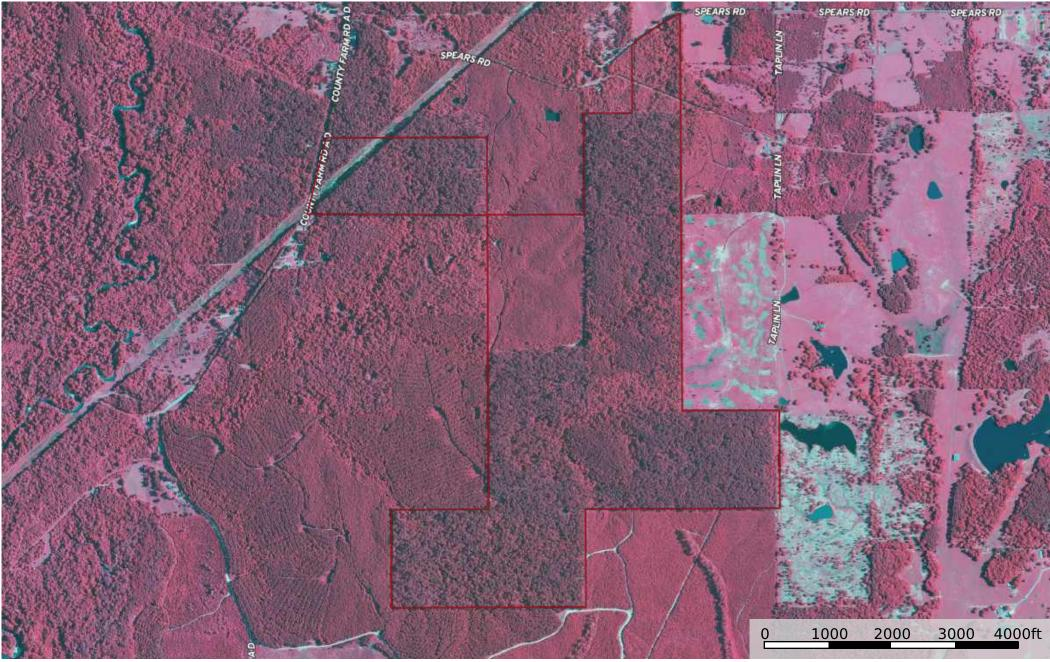
























| All Polygons 472.6 ac

SOIL CODE	SOIL DESCRIPTION	ACRES	%	CAP
SmD	Smithdale sandy loam, 8 to 12 percent slopes	40.7	8.6	4e
SmE	Smithdale sandy loam, 12 to 35 percent slopes	176.5	37.34	7e
PrB	Providence silt loam, 2 to 5 percent slopes	110.2	23.33	2e
Ar	Ariel silt loam, 0 to 2 percent slopes, occasionally flooded	34.9	7.38	2w
OrB	Ora loam, 2 to 5 percent slopes	24.1	5.1	2e
RuC	Ruston sandy loam, 5 to 8 percent slopes	31.0	6.56	3e
SmE3	Smithdale sandy loam, 12 to 35 percent slopes, severely eroded	6.6	1.4	7e
SaE	Saffell gravelly sandy loam, 12 to 30 percent slopes	17.7	3.74	7e
SmD3	Smithdale sandy loam, 8 to 12 percent slopes, severely eroded	4.5	0.95	6e
RuB	Ruston sandy loam, 2 to 5 percent slopes	26.5	5.6	3e
TOTALS		472.6	100%	4.46

17.6 ac

SOIL CODE	SOIL DESCRIPTION	ACRES	%	CAP
SmD	Smithdale sandy loam, 8 to 12 percent slopes	40.1	9.61	4e
SmE	Smithdale sandy loam, 12 to 35 percent slopes	154.3	36.95	7e
PrB	Providence silt loam, 2 to 5 percent slopes	110.2	26.4	2e
Ar	Ariel silt loam, 0 to 2 percent slopes, occasionally flooded	29.1	6.97	2w
OrB	Ora loam, 2 to 5 percent slopes	24.1	5.77	2e
RuC	Ruston sandy loam, 5 to 8 percent slopes	31.0	7.43	3e
SmE3	Smithdale sandy loam, 12 to 35 percent slopes, severely eroded	6.6	1.58	7e
SaE	Saffell gravelly sandy loam, 12 to 30 percent slopes	17.7	4.23	7e
SmD3	Smithdale sandy loam, 8 to 12 percent slopes, severely eroded	4.4	1.06	6e
TOTALS		417.6	100%	4.45

| 55.0 ac

SOIL CODE	SOIL DESCRIPTION	ACRES	%	CAP
Ar	Ariel silt loam, 0 to 2 percent slopes, occasionally flooded	5.8	10.53	2w
SmD	Smithdale sandy loam, 8 to 12 percent slopes	0.5	0.95	4e
RuB	Ruston sandy loam, 2 to 5 percent slopes	26.5	48.13	3e
SmE	Smithdale sandy loam, 12 to 35 percent slopes	22.1	40.26	7e
SmD3	Smithdale sandy loam, 8 to 12 percent slopes, severely eroded	0.1	0.13	6e
TOTALS		55.0	100%	4.52

Capability Legend

Increased Limitations and Hazards

Decreased Adaptability and Freedom of Choice Users

Land, Capability								
	1	2	3	4	5	6	7	8
'Wild Life'				•		•	•	
Forestry		٠				•		
Limited			•		(0)	•	0.0	
Moderate					(0)	•		
Intense				•				
Limited		•						
Moderate		•						
Intense								
Very Intense								

Grazing Cultivation

- (c) climatic limitations (e) susceptibility to erosion
- (s) soil limitations within the rooting zone (w) excess of water