

D Boundary



The information contained herein was obtained from sources deemed to be reliable. MaRhight Services makes no warranties or guarantees as to the completeness or accuracy thereof.

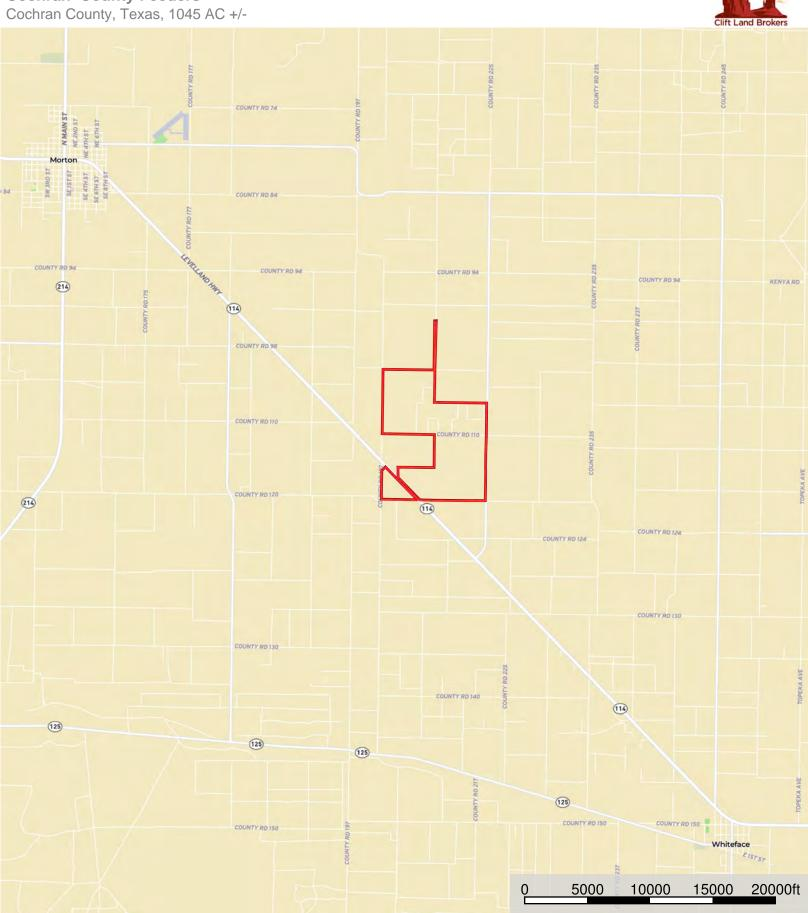




Eric Turpen P: 806-385-0905



Cochran County Feeders



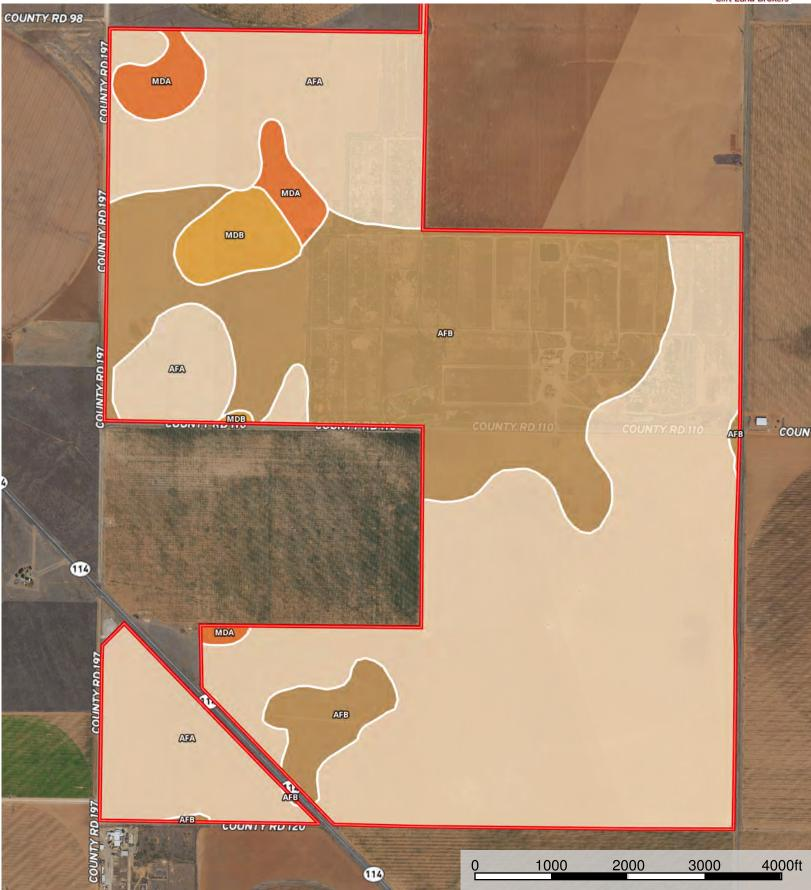
D Boundary



Cochran County Feeders

Cochran County, Texas, 1045 AC +/-





D Boundary



The information contained herein was obtained from sources deemed to be reliable. MaRhight Services makes no warranties or guarantees as to the completeness or accuracy thereof.

|D All Polygons 1018.6 ac

SOIL CODE	SOIL DESCRIPTION	ACRES	%	CAP
AfB	Amarillo fine sandy loam, 1 to 3 percent slopes	311.5	30.58	3e
MdA	Midessa fine sandy loam, 0 to 1 percent slopes	28.4	2.79	3e
AfA	Amarillo fine sandy loam, 0 to 1 percent slopes	655.5	64.36	3e
MdB	Midessa fine sandy loam, 1 to 3 percent slopes	23.2	2.28	3e
TOTALS		1018.6	100%	3.0

|D Boundary 954.5 ac

SOIL CODE	SOIL DESCRIPTION	ACRES	%	CAP
AfB	Amarillo fine sandy loam, 1 to 3 percent slopes	310.5	32.53	3e
MdA	Midessa fine sandy loam, 0 to 1 percent slopes	28.4	2.97	3e
AfA	Amarillo fine sandy loam, 0 to 1 percent slopes	592.4	62.06	3e
MdB	Midessa fine sandy loam, 1 to 3 percent slopes	23.2	2.44	3e
TOTALS		954.5	100%	3.0

|D Boundary 64.1 ac

SOIL CODE	SOIL DESCRIPTION	ACRES	%	CAP
AfB	Amarillo fine sandy loam, 1 to 3 percent slopes	1.0	1.52	3e
AfA	Amarillo fine sandy loam, 0 to 1 percent slopes	63.1	98.48	3e
TOTALS		64.1	100%	3.0

Capability Legend

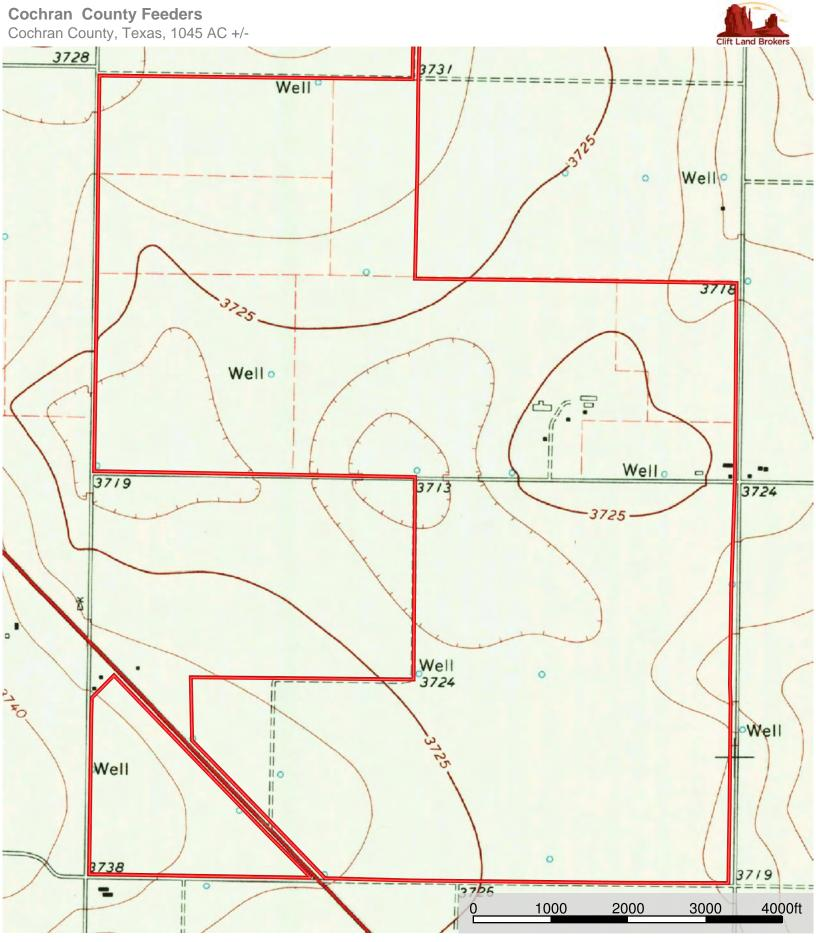
Increased Limitations and Hazards

Decreased Adaptability and Freedom of Choice Users

Land, Capability								
	1	2	3	4	5	6	7	8
'Wild Life'								
Forestry								
Limited					+			
Moderate								
Intense								
Limited								
Moderate								
Intense								
Very Intense								

(c) climatic limitations (e) susceptibility to erosion

(s) soil limitations within the rooting zone (w) excess of water



D Boundary





